The Sea Floor Drill Rigs MARUM-MeBo

T. Freudenthal



Foto: T. Klein; MARUM-MeBo70 on the ice-breaking research vessel POLARSTERN in the Amundsen Sea Embayment during expedition PS104



Future 2024 workshop; Freudenthal - MeBo




The MARUM-MeBo drilling systems

MARUM-MeBo70



MARUM-MeBo200



MeBo: Meeresboden-Bohrgerät

Robotic drill for getting cores from soft sediments and hard rocks deployed on the sea bed, remotely powered and controled from the vessel

2000 m	Deployment depth	2700 m
70 m	Drilling depth	200 m
10 t	Weight in air	10 t
Fits into 20' cont.	size	Transp. as 20' cont.





MeBo deployment statistics 2005 - 2023

MARUM-MeBo70

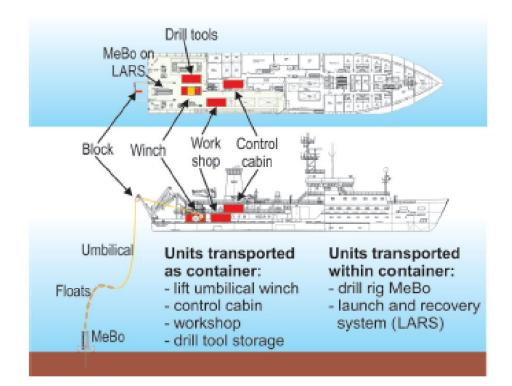


MARUM-MeBo200



2008 (2005)	 Start of operation (conventional coring) 	2014
22	 Number of expeditions 	6
189	 Number of deployments 	41
80.85 m	 Maximum drilling depth 	147.4 m
4229 m	 Total drilling length 	2619 m
67%	 Average core recovery 	68%
marum	um Future 2024 workshop; Freudenthal - MeBo	

Concept of MeBo



- Umbilical is used to lower the drill rig to the sea floor
- Umbilical is used for energy supply and remote control from the vessel
- Transport of the system within 20' shipping containers, that are mounted on the working deck of the research vessel

Fig. 1. Typical operational setup for a remote-controlled drill rig that is lowered to the sea floor. As an example, the sea floor drill rig MeBo and the research vessel *Maria S. Merian* is shown.

Freudenthal and Wefer, 2013

- Since 2008: use of H-size wire line coring technique
- Since 2010: development of bore hole logging and testing capability Sensors: SGR, Dual Induction, Acoustic, Magnetic Susceptibility, Temperature, CPT
- Since 2012: Installation of Circulation Obviation Retrofit Kits (CORK)



Shallow drilling (up to 200 mbsf) with sea bed drill rigs

Operational features:

- Drilling from a stable platform at the sea bed is prerequisite for high core quality
- Combination of open hole and core drilling is possible
- Multiple hole drilling is conducted when a continuous record is needed
- Transect drilling in dipping strata allows for collecting cores with a range of different ages

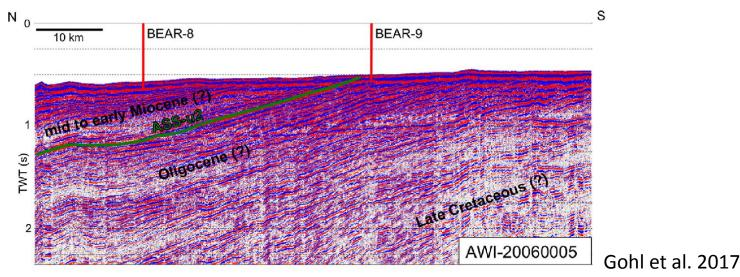



Figure 5. Seismic record from the middle shelf of the western ASE shows dipping older shelf sequence with a presumed stratigraphic age and unconformity ASSu2 from Gohl et al. (2013). The Parasound records on top show some of the dipping layer boundaries of the sequence overlain by a thin glacial and postglacial drape at drill sites BEAR-8 and BEAR-9. The vertical axes in both record types are two-way traveltime (TWT).

> Universität Bremen



Future 2024 workshop; Freudenthal - MeBo

Scientific Applications of MARUM-MeBo: Hard rock drilling on the Antarctic continental shelf



Article

Temperate rainforests near the South Pole during peak Cretaceous warmth

https://doi.org/10.1038/s41586-020-214
Received: 1 October 2019
Accepted: 23 January 2020
Published online: 1 April 2020
Check for updates

Johann P. Klages^{1C2}, Ulrich Salzmann², Torsten Bickert³, Claus-Dieter Hillenbrand⁴, Karsten Gohl¹, Gerhard Kuhn¹, Steven M. Bohaty⁵, Jürgen Titschack³⁸, Juliane Müller^{13,7}, Thomas Frederichs³⁷, Thorsten Bauersachs⁸, Werner Ehrmann⁹, Tina van de Flierdt¹⁰, Patric Simöse Pereira¹⁰⁴⁴, Robert D. Latter⁴, Gerrit Löhman¹³¹, Igor Niezgodzki¹¹⁷, Gabriele Uenzelmann-Neben¹, Maximilian Zundel⁷, Cornelia Spiegel⁷, Chris Mark¹³¹⁵, David Chew¹³, Jane E. Francis⁴, Gerrot Nehrke¹, Florian Schwarz², James A. Smith⁴, Tim Freudenthal³, Oliver Esper¹, Heiko Pälike³⁷, Thomas A. Ronge¹, Ricarda Dziadek¹⁸ & the Science Team of Expedition PS104*

- First drilling ever in the Amundsen Sea embayment
- Drilling of transects on dipping strata allowed sampling of different time windows documenting the West Antarctic glaciation history
- Oldest strata drilled from upper Cretaceous

MeBo drilling was required since

- Glacial diamictons and older sedimentary rocks were not suitable for gravity coring
- MeBo was deployed from ice breaking vessel due to ice conditions





Scientific Applications of MARUM-MeBo: Coring cold water coral mounds down to the base





Cold-water coral mounds in the western Mediterranean Sea: New insights into their initiation and development since the Mid-Pleistocene in response to changes of African hydroclimate



C. Wienberg ^{a, *}, T. Krengel ^b, N. Frank ^b, H. Wang ^{a, c}, D. Van Rooij ^d, D. Hebbeln ^a

C. Wienberg, T. Krengel, N. Frank et al.

Quaternary Science Reviews 293 (2022) 107723

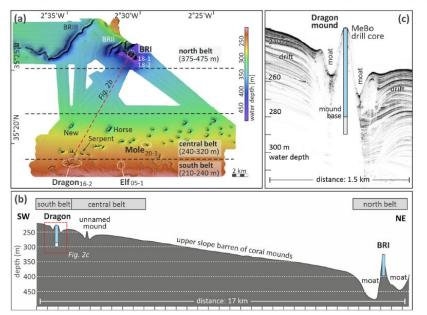
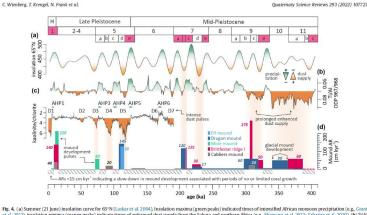


Fig. 2. The East Melilla cold-water coral mound province. (a) Shaded-relief map showing the East Melilla coral mounds/ridges, which are grouped into three belts (modified after Hebbeln 2019). The location of MeBo drill sites on top of Brittlestar ridge 1 (BRI) and Dragon mound, and gravity cores collected from BRI, Mole and Elf mounds are indicated by dotted circles (core-lbs: GeoBis Ixx-x). The dashed red line indicates the position of the altitude profile corosing the MeBo drill sites on top of the shallow Dragon mound in the SW and of the steep and large BRI in the NE. The dashed red how indicates the drill site on Dragon mound shown in detail in Fig. 2c. (c) Sub-bottom profile showing the Dragon mound surrounded by moats and drift sediments. The position of the MeBo core penetrating the mound base is indicated (blue: coral-barreng sediments, white: coral-barren sediments). (for interpretation of the references to colour in this figure legend, the reader is referred to the Web version of this article.)





- Cold water coral mounds were cored down to the mound base
- The onset of mound growth occured in the Mid-Pleistocene
- Mound growth in the Western Mediterranean Sea showed a remarkebly coherent pattern with precession driven changes in African hydroclimate

MeBo drilling was required since

• Deep drilling with MeBo allowed to reach the base of the mound



Future 2024 workshop; Freudenthal - MeBo



Scientific Applications of MARUM-MeBo: Gas hydrate dissociation off Svalbard



ARTICLE

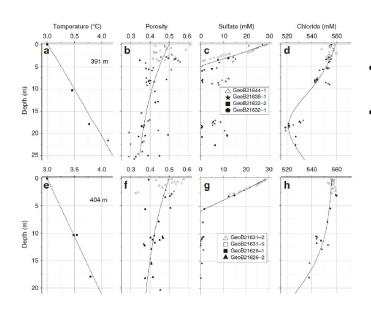
NATURE COMMUNICATIONS | (2018)9-83

1038/14467-072-02550-9 OPEN

Gas hydrate dissociation off Svalbard induced by isostatic rebound rather than global warming

Klaus Wallmann¹, M. Riedel ⁽⁶⁾, W.L. Hong ^(2,3), H. Patton ⁽⁶⁾, A. Hubbard ⁽⁶⁾, ^{3,4}, T. Pape⁵, C.W. Hsu⁵, C. Schmidt¹, J.E. Johnson⁶, M.E. Torres⁷, K. Andreassen³, C. Berndt ⁽⁶⁾, ⁽⁶⁾, G. Bohrmann ⁽⁶⁾, ⁵

DOI: 10.1038/s41467-017-02550-9 www.nature.com/naturecommunicatio



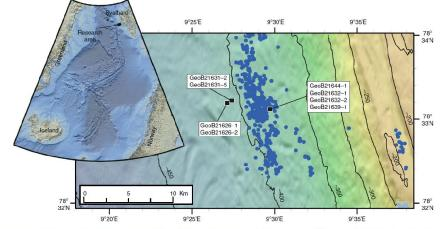


Fig. 1 Location of coring sites and gas flares. Gas flares (blue dots) were identified during a previous cruise¹¹. Locations are listed in Supplementary Table 1

- Porewater salinity anomalies indicate dissociation of gas hydrates
- Temperature gradients were used to identify gas hydrate stability zone

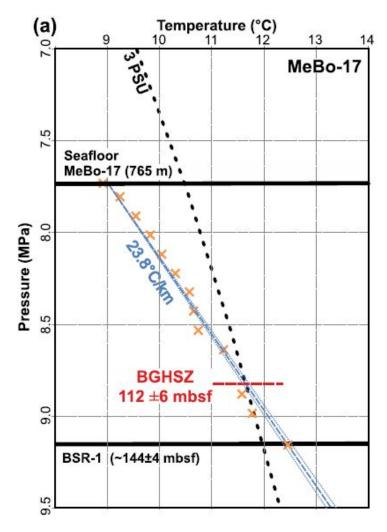
MeBo drilling was required since


- Glacial diamictons were not suitable for gravity coring
- Drilling through and sampling of authigenic carbonates
- Base of gas hydrate stability zone within the reach of MeBo





Scientific Applications of MARUM-MeBo: Temperature gradient and gas hydrate stability zone at the Danube Deep Sea Fan





MeBo-17/1

In-situ borehole temperature measurements confirm dynamics of the gas hydrate stability zone at the upper Danube deep sea fan, Black Sea



Area 2

Michael Riedel^{a,*}, Tim Freudenthal^b, Jörg Bialas^a, Cord Papenberg^a, Matthias Haeckel^a, Markus Bergenthal^b, Thomas Pape^{b,c}, Gerhard Bohrmann^{b,c}

- A formation temperature profile down to 144 mbsf was aquired
- Base of gas hydrate stability zone (BGHSZ) is located about 30 m above the occurence of free gas indicated by the bottom simulating reflector (BSR)

MeBo drilling was required since

 Bottom seismic reflector is beyond the reach of gravity/piston corer and typical heat flow probes





Scientific Applications of MARUM-MeBo: Core Log Seismic Integration at the Danube Deep Sea Fan




Fig. 10. Physical properties for Site MeBo-17 (GeoB22605) and Site MeBo-19 (GeoB22620): Core-based bulk density, grain density, porosity, electrical resistivity (core-based values are corrected for in situ conditions), and magnetic susceptibility are shown. Pewave velocity and natural gamma radiation are for Site MeBo-17, electrical resistivity is from Site MeBo-19, – 40 south of Site MeBo-17. Lithologic units for Site MeBo-17 are shown as vertical column on the right-hand side.

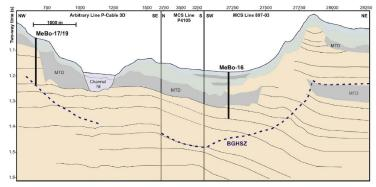



Fig. 15. Regional stratigraphy and line-drawing from seismic display of Fig. 3 around MeBo drill sites and the S2 channel. Drilling at Site MeBo-16 intersected an older sequence of stratigraphic Unit B (old levee complex) than at Site MeBo-17/19. Also, the upper sediments (stratigraphic Units A1 and A2) are intersected by several mass transport deposits (MTDs). The base of the (sl) methane gas hydrate stability zone (BGHSZ) is shown by the blue dashed line. (For interpretation of the references to color in this figure legend, the reader is referred to the Web version of this article.)



MeBo-17/1

M. Riedel^{a,*}, T. Freudenthal^b, M. Bergenthal^b, M. Haeckel^a, K. Wallmann^a, E. Spangenberg^c, J. Bialas^a, G. Bohrmann^{b,d}

- Cores and borehole logging data were collected at three sites down to >140 m
- By combination of core data, bore hole logging data and seismic profiles the stratigraphy and architecture of a channel/levee-complex within the Danube Sea Fan was reconstructed

MeBo drilling was required since

Danube deep-sea fan, Black Sea

• MeBo borehole logging provides continuous in-situ data of geophysical properties





Area 2

Scientific Applications of MARUM-MeBo: Paleoenvironmental reconstructions by drilling marine sediments

PALEOCEANOGRAPHY, VOL. 28, 1-12, doi:10.1002/palo.20047, 2013

Changes in the advection of Antarctic Intermediate Water to the northern Chilean coast during the last 970 kyr

G. Martínez-Méndez,¹ D. Hebbeln,¹ M. Mohtadi,¹ F. Lamy,² R. De Pol-Holz,³ D. Reyes-Macaya,³ and T. Freudenthal¹

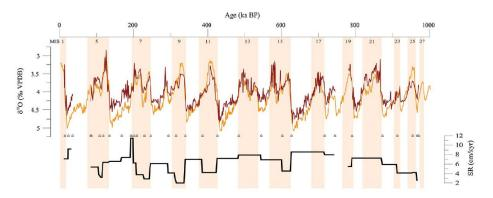
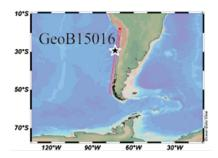


Figure 3. Age model for site GeoB15016. The age model was derived by linking the benthic δ^{18} O records (brown) of MeBo core GeoB15016 and of the gravity core GeoB15005-1 (corresponding to the period from 33 to 8 ka) to the LR04 global benthic δ^{18} O stack of *Lisiecki and Raymo* [2005] (orange). Gaps in the site GeoB15016 δ^{18} O record indicate intervals missing due to reduced sediment recovery in the respective sections. White triangles indicate the tie points used for the correlation of this site to the LR04 stack. The resulting sedimentation rates (SR in cm/kyr) for site GeoB15016 are illustrated by the bold black line. Vertical shading highlights interglacial Marine Isotope Stages (MIS) indicated at the top.



- 70 m long nearly continuous sedimentary sequence was obtained by double hole drilling in 957 m water depth off northern Chile
- Sedimentary record contains 1 million years of changes in intermediate water mass characteristics in the south eastern Paciific

MeBo drilling was required since

 longer cores compared to gravity cores allow sampling of much older sediments and investigation of longer time scales





Take home messages

- Nearly 20 years of experience with MeBo technology
- Sea bed drills bridge the gap between conventional sea bed sampling from multi purpose research vessels and the services of drill ships
- Sea bed drilling is not only coring. The borehole can be used for testing, logging and long term observations
- Sampling strategy and project design have to be adapted to the technology



Foto: T. Klein



