
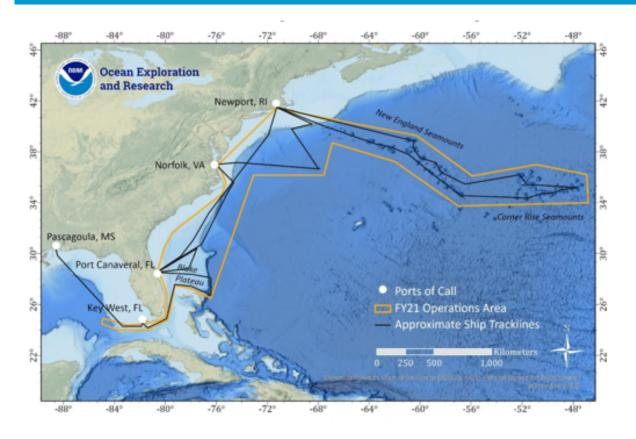
NOAA Update DeSSC Meeting June 2021

Rachel Medley Chief, Expeditions & Exploration Division NOAA Ocean Exploration





FY21 Okeanos Explorer Operations Overview



April - May: Mapping shakedown and acceptance of the EM304 sonar system, Blake Plateau mapping, *Orpheus* AUV technology demonstration


June - July: ROV shakedown, North Atlantic Stepping Stones: New England and Corner Rise Seamounts ROV expedition

August - September: Blake Plateau

Mapping



Technology Demonstration



May 14 – May 27, 2021

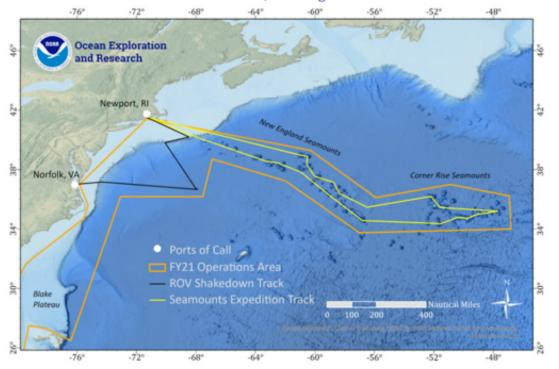
Expedition dedicated to advancing ocean exploration technologies in collaboration with the Ocean Exploration Cooperative Institute.

Goal: Complete engineering trials for new WHOI *Orpheus* AUV and refine eDNA sampling protocols on *Okeanos Explorer*.



New England and Corner Rise Seamounts





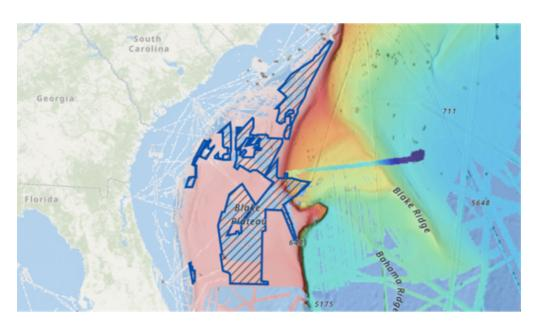
June 30 - July 29, 2021

2021 North Atlantic Stepping Stones: New England and Corner Rise Seamounts

Goal: Deliver on ASPIRE priorities and conduct ROV operations along under-explored high seas seamount chain



Blake Plateau Mapping



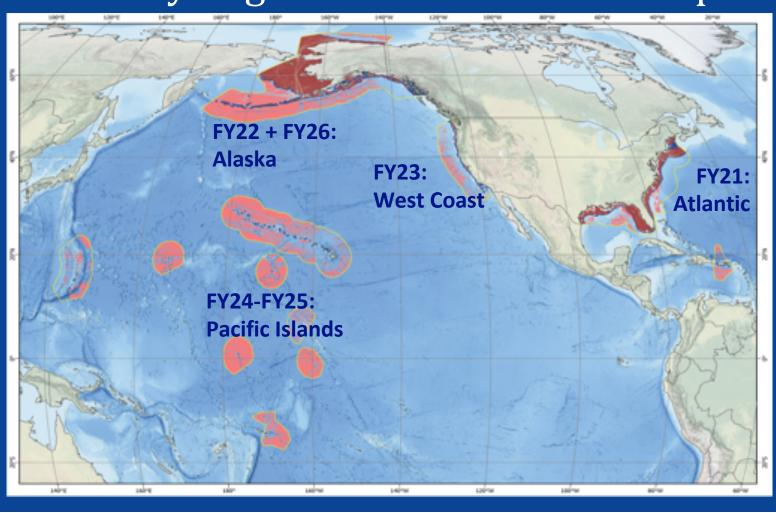
August 13 – August 31, 2021 and September 4 – September 28, 2021

Blake Plateau Mapping

GOAL: To complete or nearly complete deepwater mapping (>200m) coverage along the Blake Plateau.



Future Priority Regions for NOAA Ocean Exploration

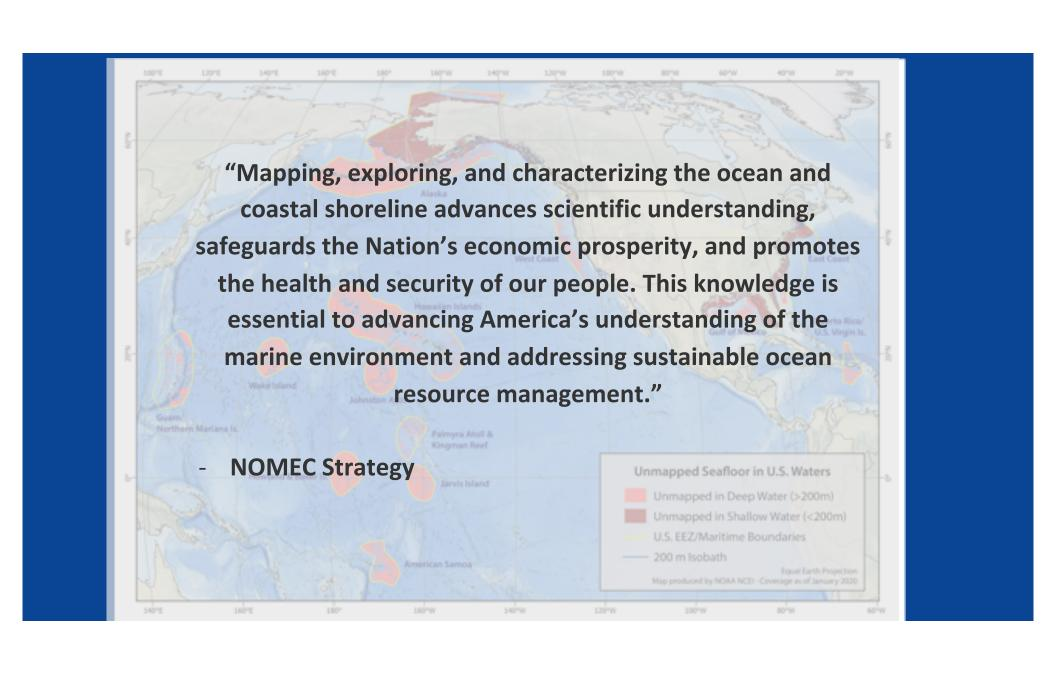


FY22 Notice of Funding Opportunity

NOAA Ocean Exploration is soliciting proposals to conduct or support ocean exploration resulting in outcomes that provide or enable initial assessments about unknown or poorly understood regions of U.S. waters.

- Proposals should be focused on the themes of ocean exploration, marine archaeology, and technology
- Pre-proposals are due June 21, 2021; full proposals are due October 8, 2021
- \$3 million in anticipated funding
- Questions may be directed to oer.ffo2022@noaa.gov
- The Notice of Funding Opportunity can be found <u>here</u>
- See our website for answers to FAQs and other relevant information





National Strategy Goals

GOALS

- Coordinate Interagency Efforts and Resources to Map, Explore, and Characterize the United States EEZ
- Map the United States EEZ
- Explore and Characterize Priority Areas of the United States EEZ
- Develop and Mature New and Emerging Science and Technologies to Map, Explore, and Characterize the United States EEZ
- Build Public and Private Partnerships to Map, Explore, and Characterize the United States EEZ



Drivers for the National Strategy

