

# Healy 2004 final schedule

Mar 22- Apr 3	Shakedown
May 4-10	NOAA NDBC
May 15- Jun 23	SBI Spring process
Jul 18- Aug 26	SBI Summer Process
Sep 2- Oct 1	SBI Mooring recovery
Oct 6- Oct 25	NOAA LOS Mapping

137 Science days

# 2004 SOO Gravimeter IC no-gyro



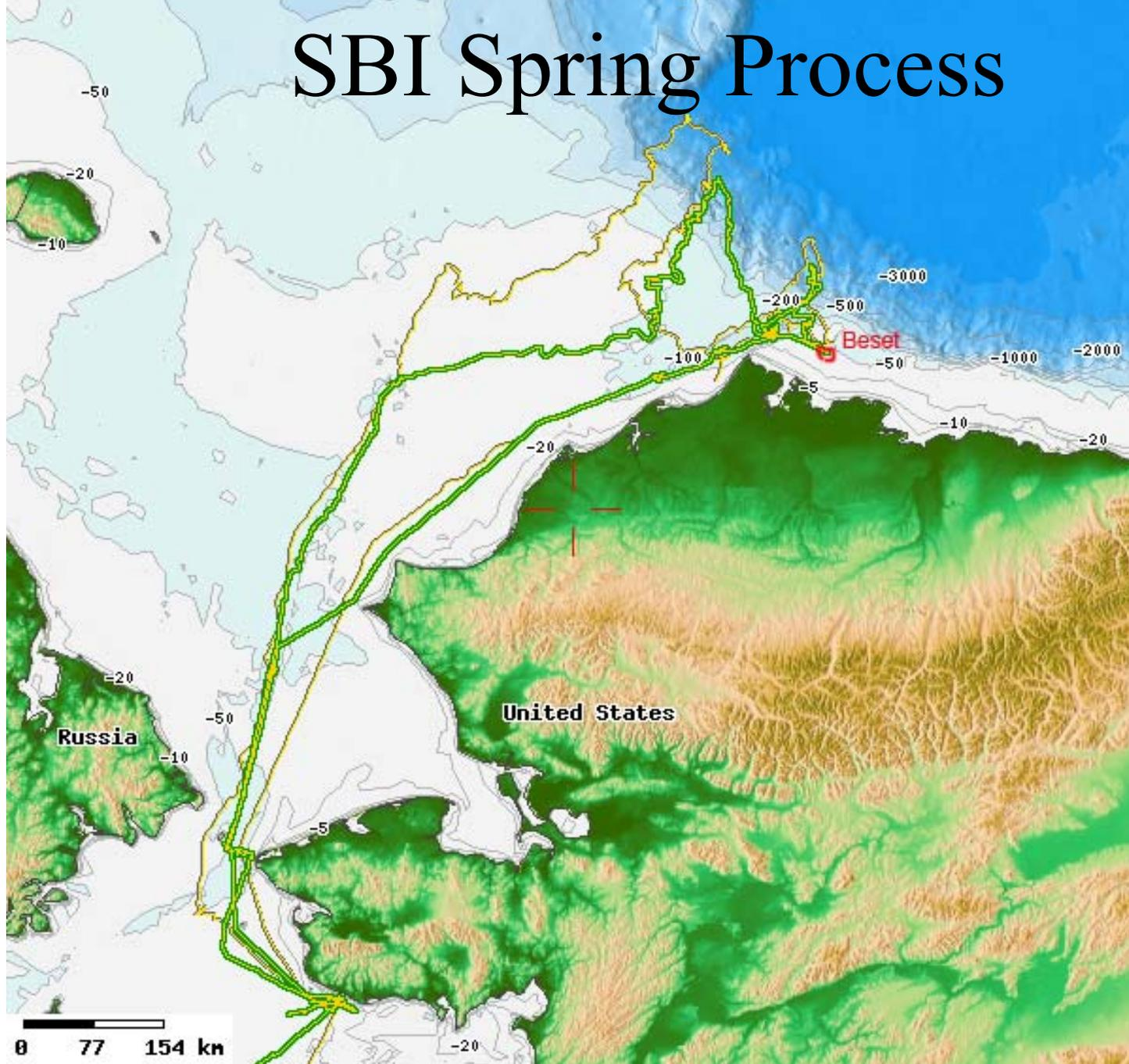
# DART Mooring recovery







# SBI Spring Process












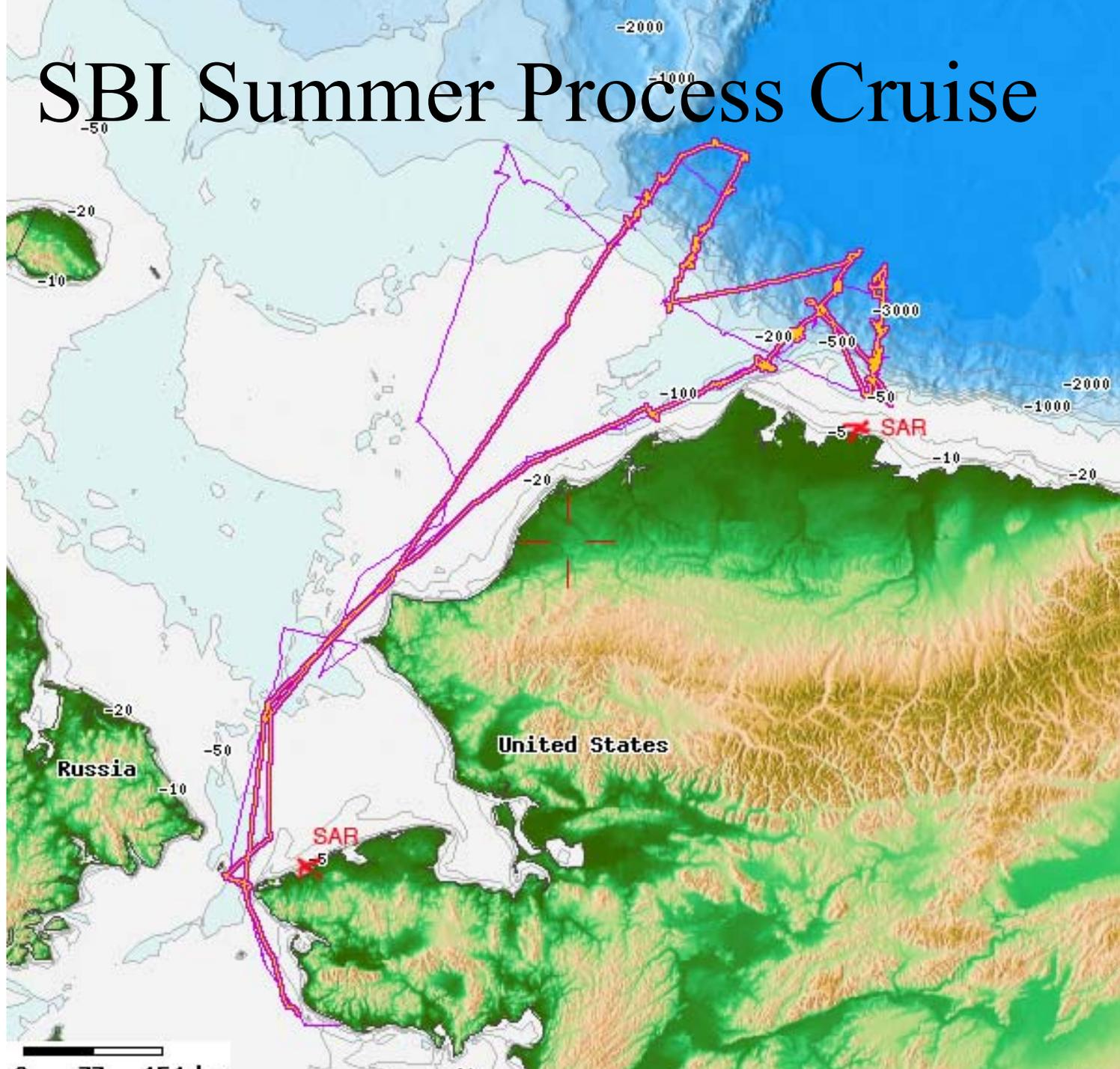
# Science Seawater







# SBI Summer Process Cruise



Healy SAR July 29, 2004









9/30/2004 0800 GMT

77°N

● Current position

◆ CTD station

75°N

73°N

Beaufort  
Sea

71°N

Chukchi  
Sea

Alaska

69°N

67°N

65°N

Bering  
Strait

180°W

175°W

170°W

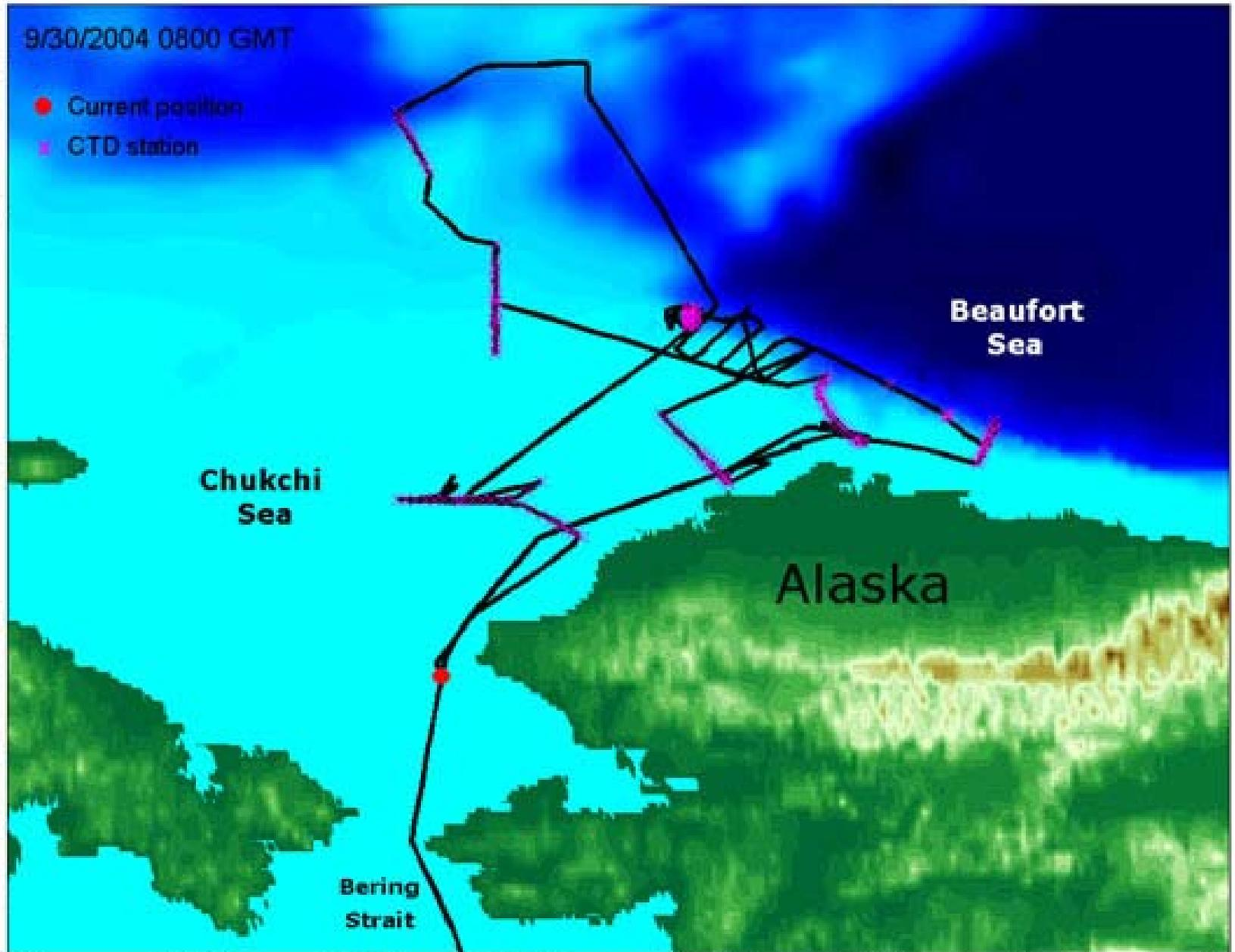
165°W

160°W

155°W

150°W

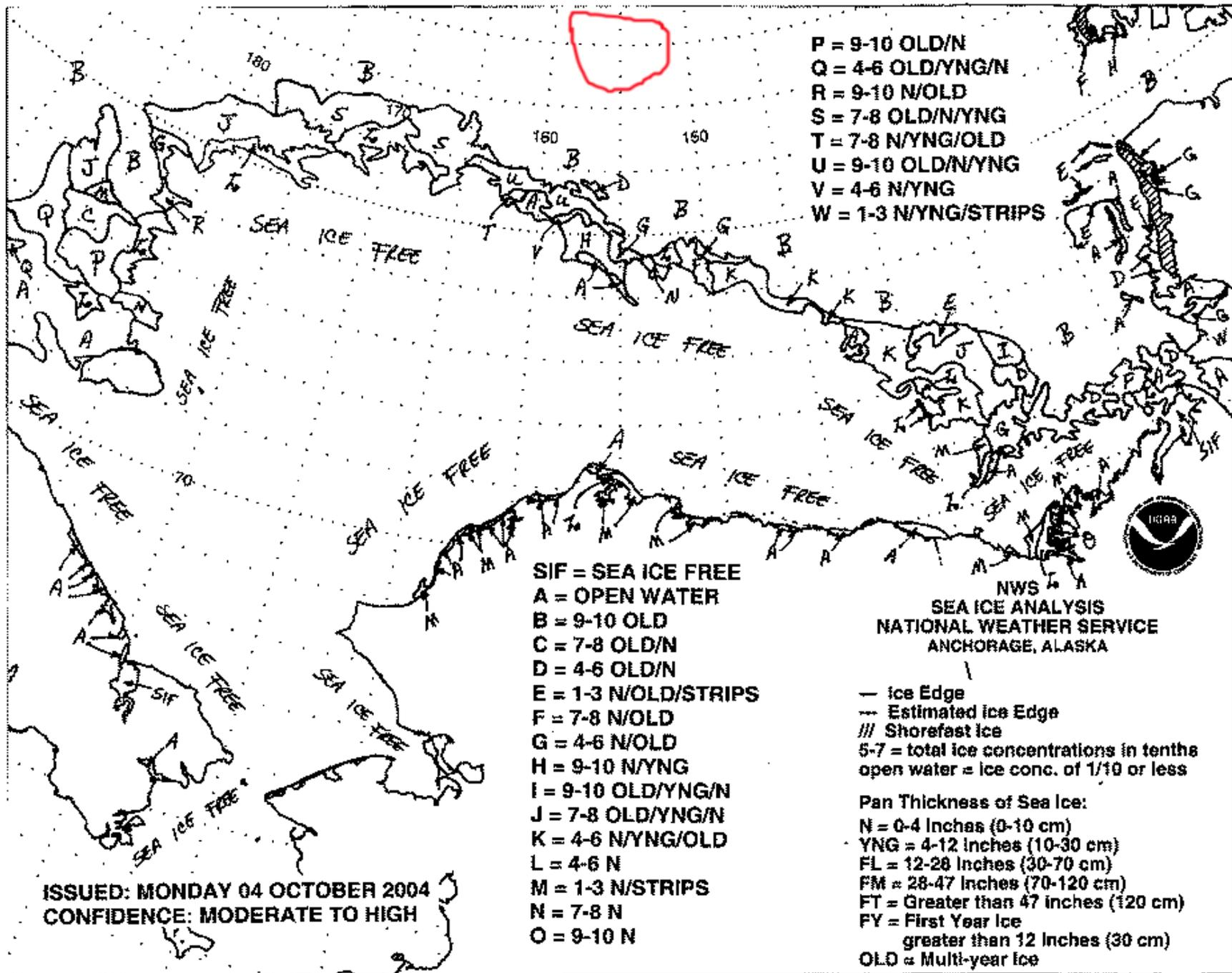
145°W

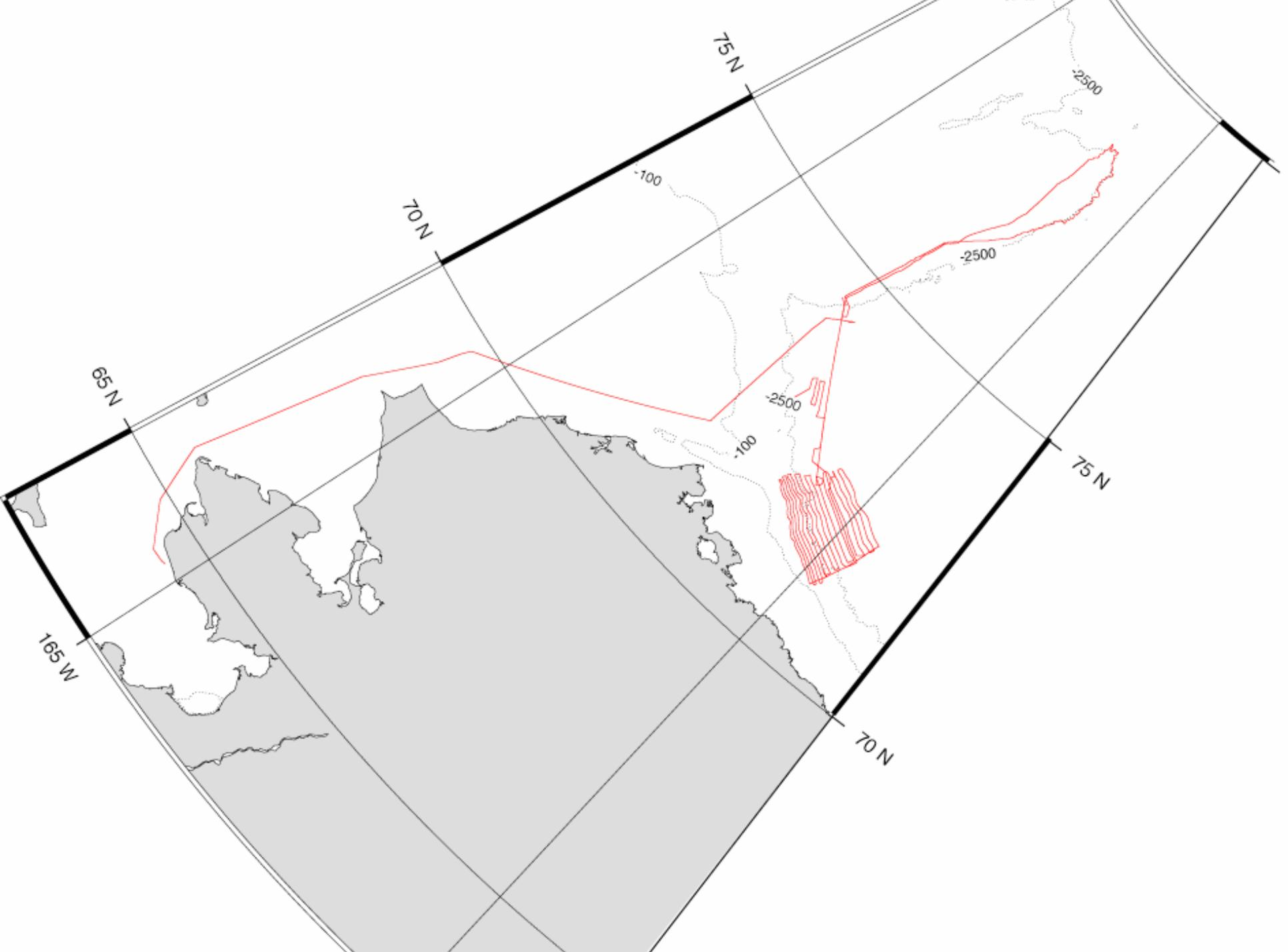





# SBI Mooring recovery









# FOS Multibeam Survey

