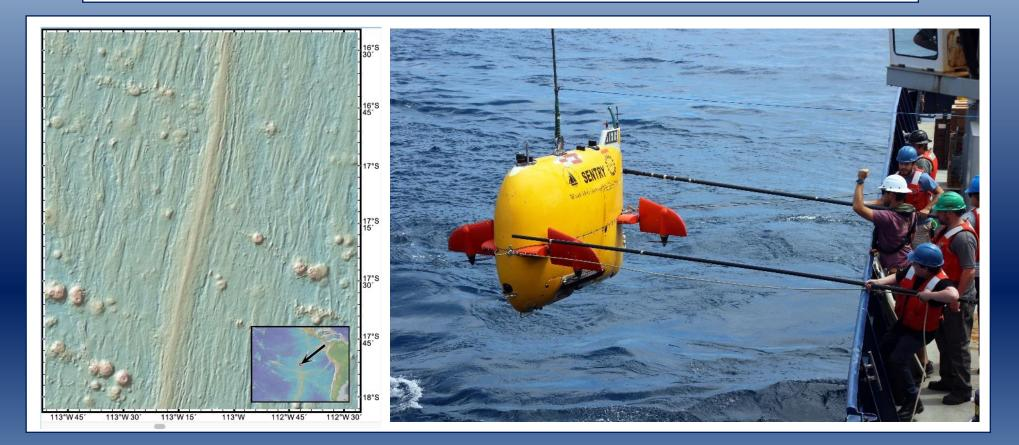
Investigating Seafloor Venting at the Southern EPR using the Sentry AUV




Joe Resing (NOAA-PMEL), Chief Scientist Chris German (WHOI), Co-Chief Scientist Scott White (U of SC) presenting

LETTER

doi:10.1038/nature14577

Basin-scale transport of hydrothermal dissolved metals across the South Pacific Ocean

Joseph A. Resing¹, Peter N. Sedwick², Christopher R. German³, William J. Jenkins³, James W. Moffett⁴, Bettina M. Sohst² & Alessandro Tagliabue³





Hydrothermal Fe cycling and deep ocean organic carbon scavenging: Model-based evidence for significant POC supply to seafloor sediments



C.R. German^{a,*}, L.L. Legendre^{b,c}, S.G. Sander^d, N. Niquil^e, G.W. Luther III^f, L. Bharati^g, X. Han^h, N. Le Brisⁱ

Table 7

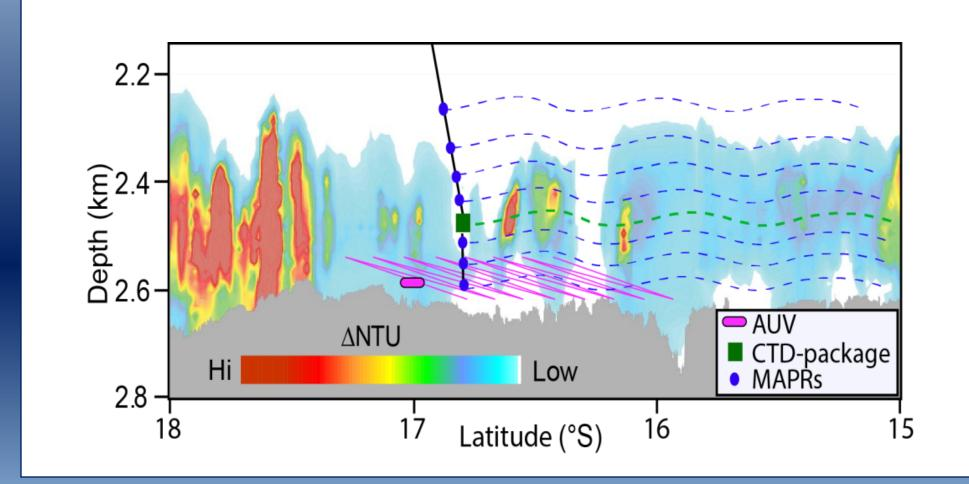
Summary of values for a range of key parameters derived from model calculations of Fe and C_{org} cycling in submarine hydrothermal plumes.

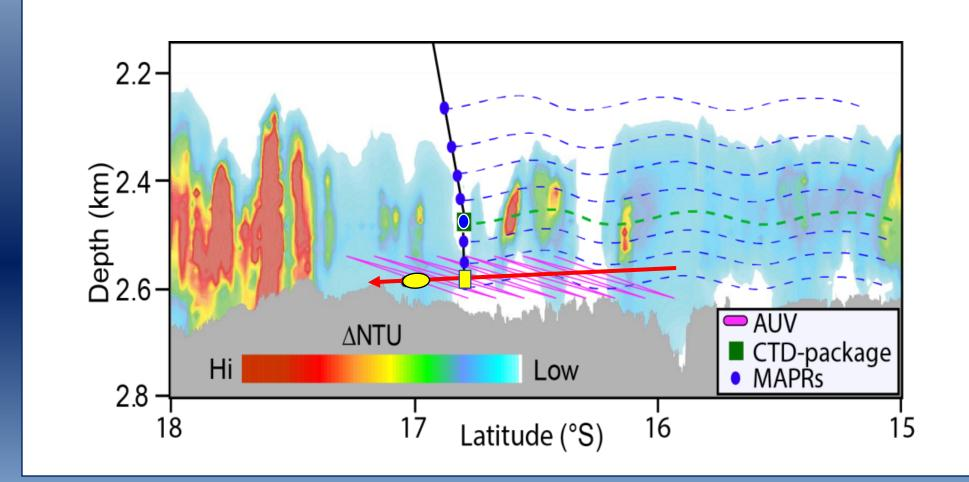
Parameter	Range	Units
Axial hydrothermal Heat-Flow Ratio (HFR) values	0.1-0.5	Dimensionless
Fraction of Fe delivered to non-buoyant plumes from hydrothermal venting that persists in dissolved form as it disperses into the ocean interior.	1.0-4.0	%
Fraction of Fe export flux derived from diffuse flow ^a	10 02 78–99	%
that is delivered to seafloor sediments across the global deep ocean ^a	0.010-0.007	, g c y, '

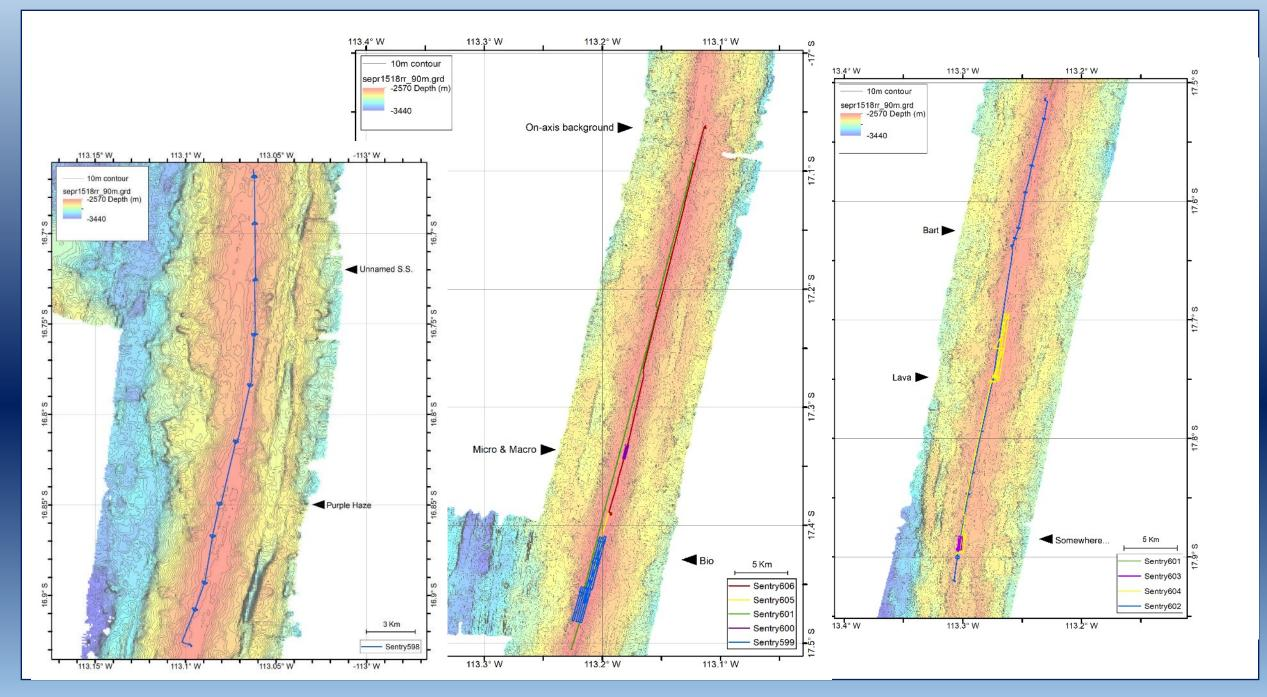
^a For the case in which 1.0–4.0% of total vent-supplied Fe persists in dissolved form in dispersing, non-buoyant hydrothermal plumes (see *Discussion* for details).

Could all this becoming from something OTHER than "black smoker" high temperature venting?

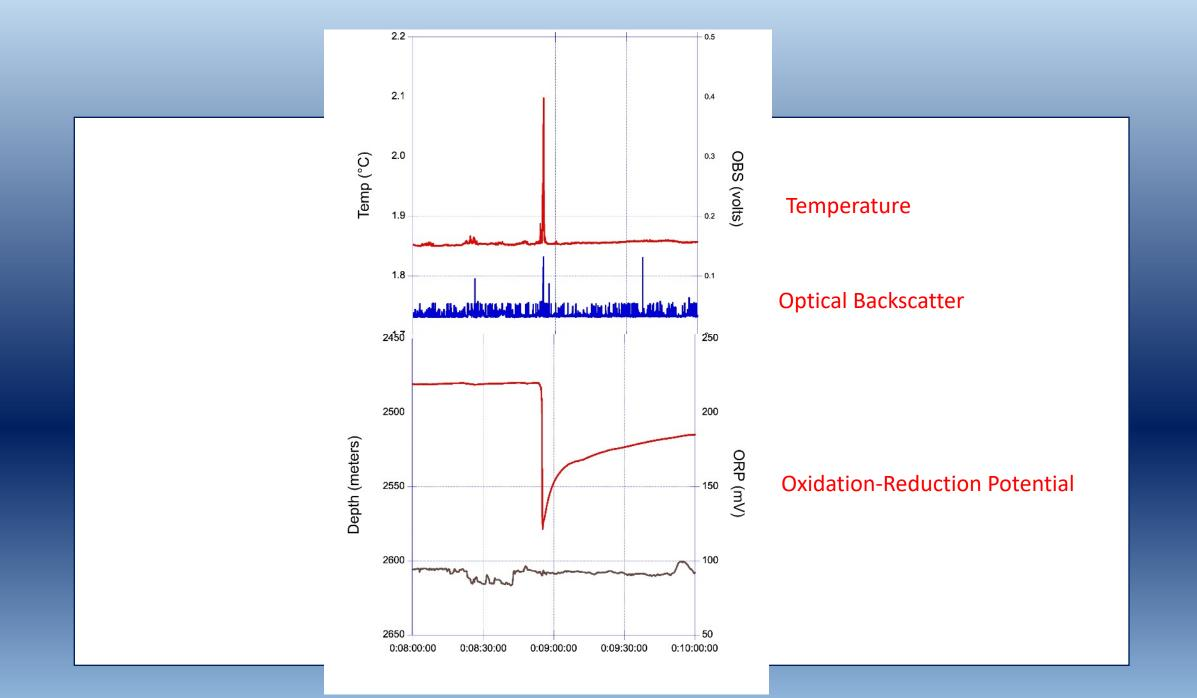
Earth and Planetary Science Letters 419 (2015) 143-153

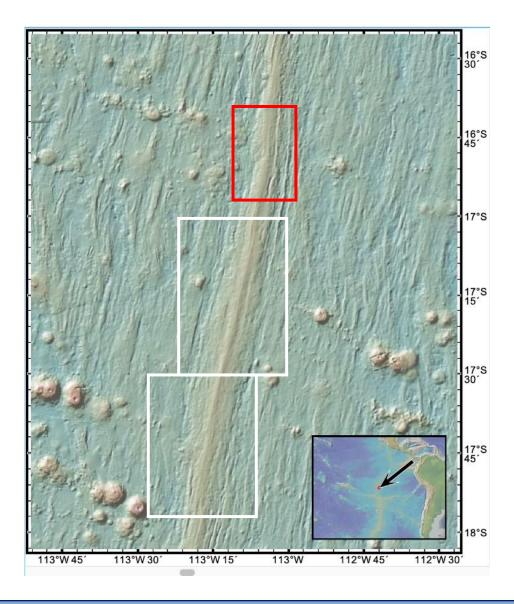


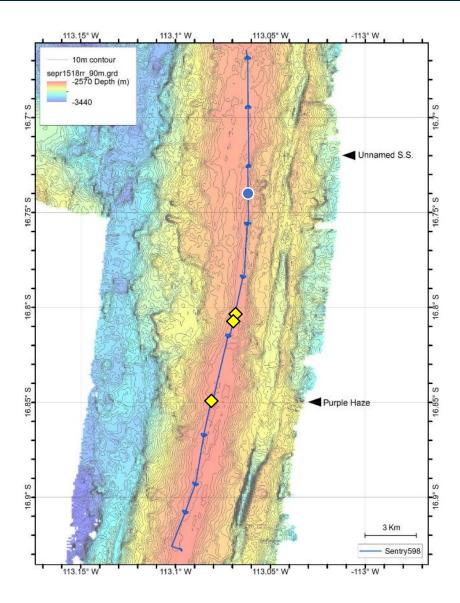


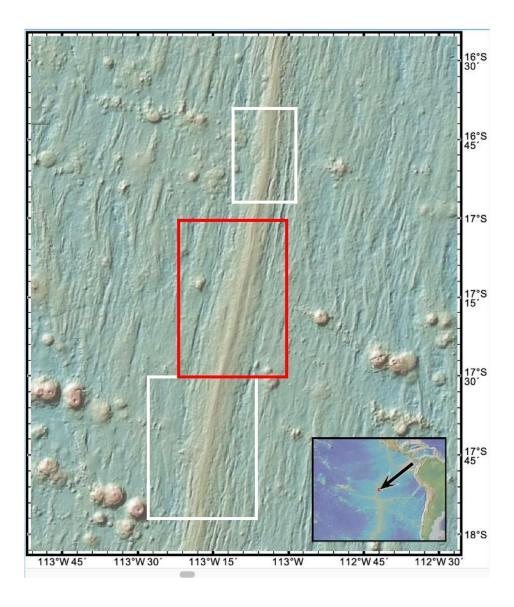


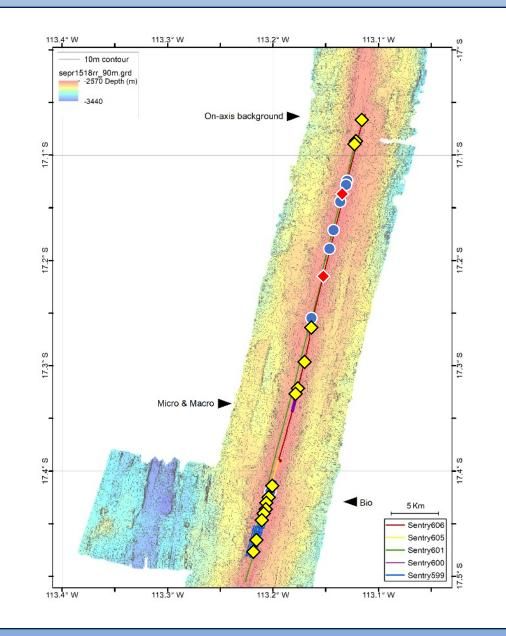


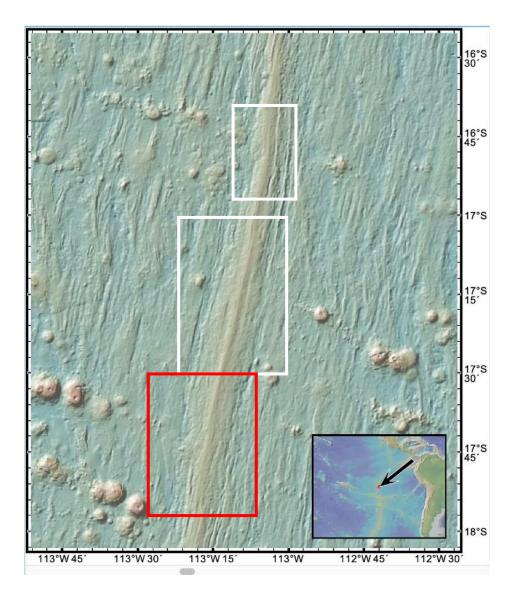


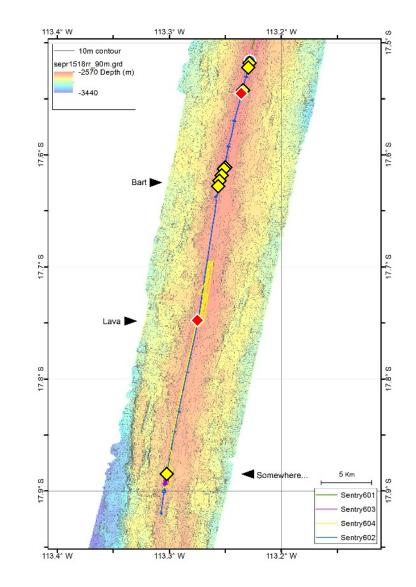

















sentry.20211018.213643877067.869.tif 2021/10/18 21:36:43 UTC Lot: -17.74702501 Lon: -113.27411287 Depth: 2615.48 Alt: 8.93 Hdg: 276.26 TEMP: 1.93 SAL: 34.67 OPT: 142.89 ORP: -0.01272V/s OBS: 0.0443




sentry.20211008.204700313589.1486.tif 2021/10/08 20:47:00 UTC Lot: -17.42790110 Lon: -113.20501101 Depth: 2563.50 Alt: 8.81 Hdg: 11.29 TEMP: 1.87 SAL: 34.66 OPT: 143.88 ORP: -0.0001128V/s OBS: 0.0463



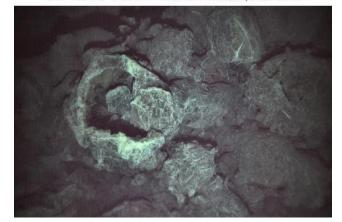
sentry.20211009.035612247056.4881.tif 2021/10/09 03:56:12 UTC Lot: -17.44729493 Lon: -113.20989159 Depth: 2559.14 Alt: 13.89 Hdg: 197.89 TEMP: 1.87 SAL: 34.66 OPT: 143.59 ORP: 1.132e-06V/s OBS: 0.0495



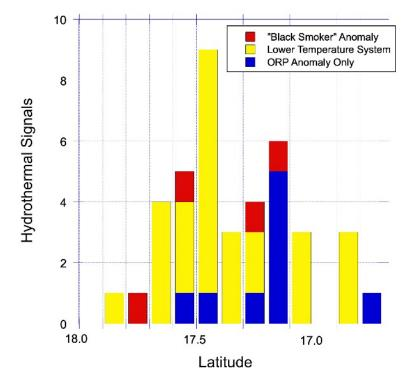
sentry.20211017.043348876852.10016.tif 2021/10/17 04:33:48 UTC Lot: -17.88655333 Lon: -113.30298509 Depth: 2652.05 Alt: 5.74 Hdg: 276.52 TEMP: 1.85 SAL: 34.67 OPT: 142.62 ORP: -8.686e-05V/s OBS: 0.0270

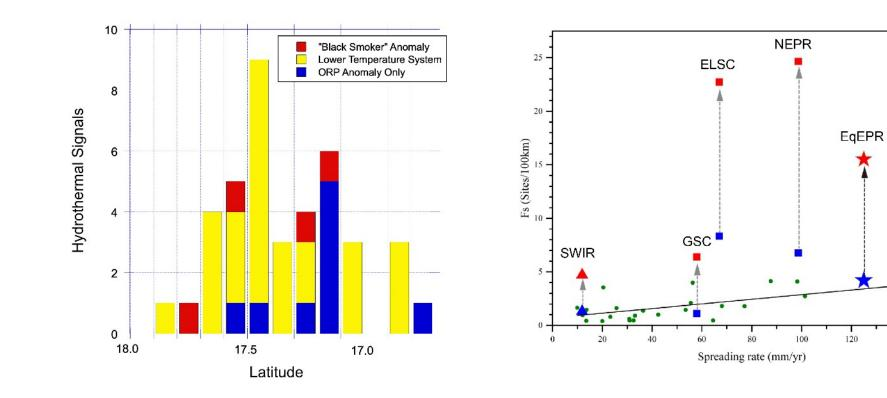


sentry.20211010.121324090634.8193.tif 2021/10/10 12:13:24 UTC Lat: -17.33556144 Lon: -113.17928636 Depth: 2590.87 Alt: 6.63 Hdg: 105.45 TEMP: 1.94 SAL: 34.67 OPT: 142.72 ORP: -0.007655V/s OBS: 0.0389



sentry.20211010.103630814404.6449.tif 2021/10/10 10:36:30 UTC Lat: -17.33945137 Lon: -113.18028255 Depth: 2591.16 Alt: 6.27 Hdg: 109.14 TEMP: 1.86 SAL: 34.66 OPT: 143.52 ORP: 0.000233V/s OBS: 0.0403



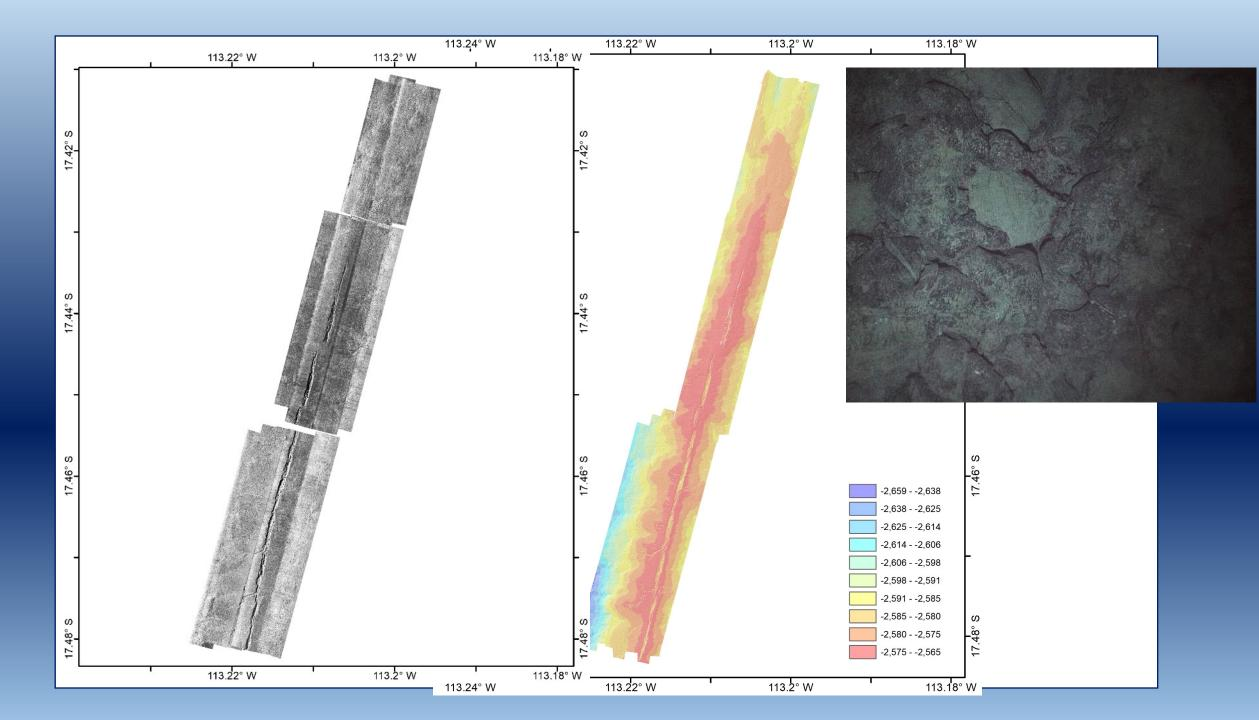


?

???

140

160



Southern EPR SEPT-0012021

88 CTD Rosette Hydrocasts 10 AUV Sentry Dives

Wave Glider