



### U.S. National Ice Center



USN USCG NOAA

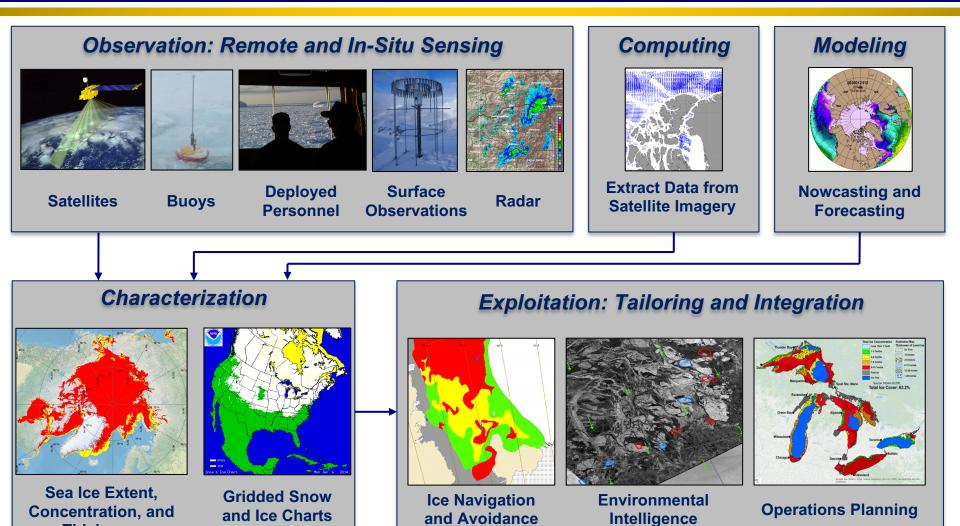
Director: CDR Heather Quilenderino, USN Deputy Director: Mr. Kevin Berberich, NOAA Presented By: LT Bailey Miller, USN

04 February 2021



### **Domain Awareness**



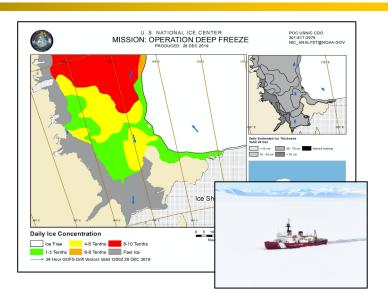


**Thickness** 



## **USNIC Tailored Support Program**





Tailored Support Program provides critical situational awareness to U.S. interests (national defense, resupply, R&D) operating in or near sea ice.

### **Products & Services:**

- Graphical and GIS support
  - Current conditions
  - 48-hour forecast
  - 45-day outlook
- Annotated satellite imagery
- Spatial analysis
- Embarked analysts

### **USNIC Requirements:**

- Submit Request For Support
- Update USNIC on any mission changes (for imagery ordering)

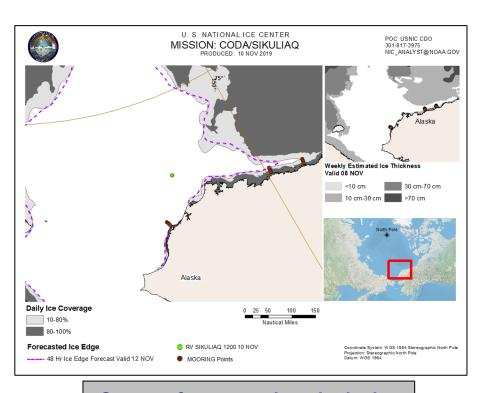
### **Embarked Analysts Requirements:**

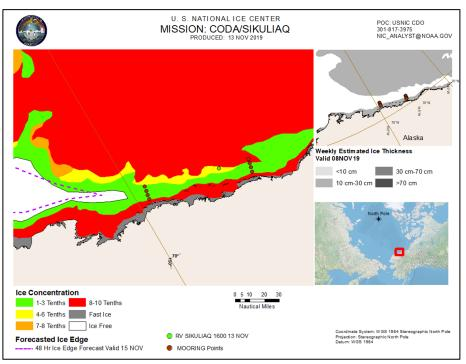
- Satellite data subscription (CERTUS)
- Travel costs (if possible)



## **Graphical Tailored Support**







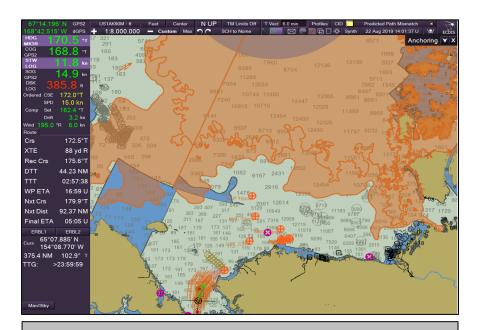
Support for a vessel not in the ice

Support for a vessel in the ice

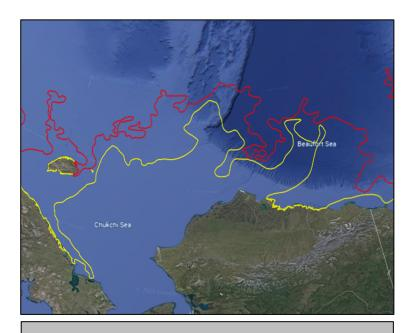


# **GIS Format Applications**





MIZ and Ice Edge shapefiles on USCGC HEALY (WAGB-20) ECDIS




MIZ and Ice Edge KML on Google Earth

**USNIC** can provide products in common GIS file formats




## **Imagery Sources**





WorldView image of USCGC
HEALY



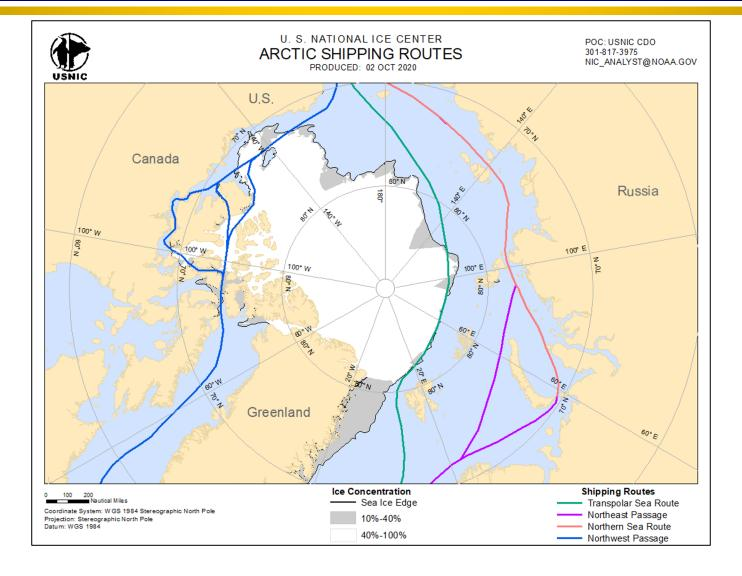
**Digital Globe image of Ice Camp SEADRAGON** 

Through various partnerships, USNIC may be able to provide high resolution optical imagery



# **Arctic Shipping Routes**

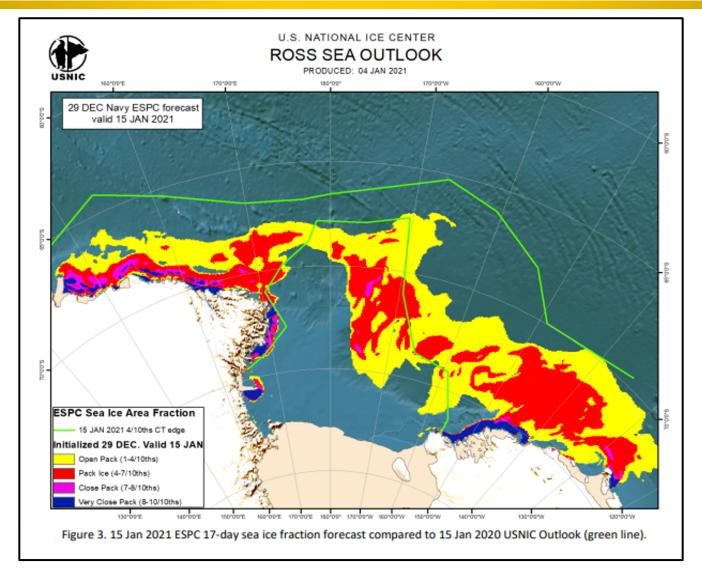






# **Navy ESPC**

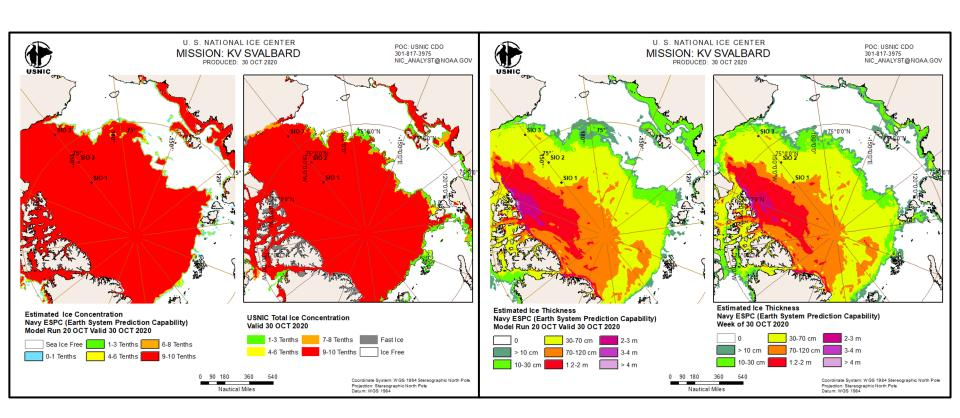






## **KV Svalbard Comparisons**





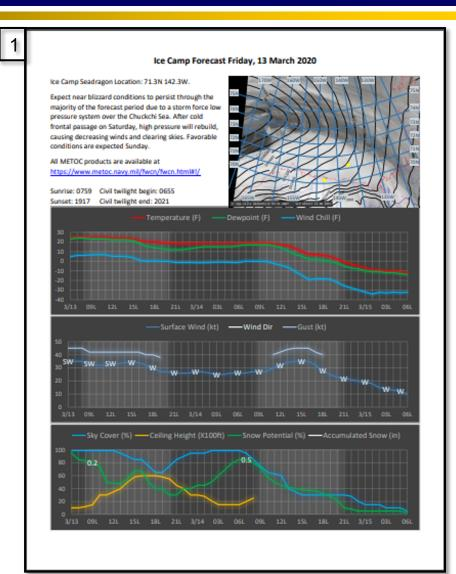
USNIC analysts are just beginning to discover all of the ways to use ESPC

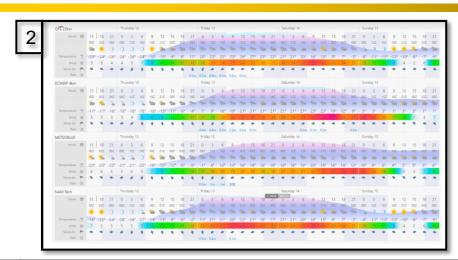


### **FWC-N Weather Products**









3	Flight	22MAR Sun		23MAR Mon		24MAR Tue		25MAR Wed		26MAR Thu		27MAR Fri		28MAR Sat	
		DH	SD	DH	SD	DH	SD	DH	SD	DH	SD	DH	SD	DH	SD
	Morning		Wind	Snow		Snow	Snow	Ceiling		Chance Snow			Wind		
	Afternoon		Wind	Snow	Chance Snow	Snow	Snow	Ceiling		Chance Snow					
	Evening		Wind	Snow	Chance Snow	lcing	Snow			Chance Snow					

TAF P053C 032355Z 0300/0400 20005KT 9999 SKC QNH2973INS BECMG 0305/0307 18008KT 9999 VCSH SCT040 BKN120 QNH2975INS TEMPO 0308/0314 6000 -SN BKN020 OVC050 BECMG 0314/0316 26010G15KT 9999 NSW FEW050 QNH2985INS TN33/0317 TN29/0400



### **NWP Planned Support**



### **USCG:**

- Request For Support
- Mission changes (for imagery ordering)
- Satellite data subscription (CERTUS)

#### **USNIC:**

- Multi-center coordination and collaboration
  - AK Sea Ice Desk, NWS, CIS, IIP, FWC-N
- Potentially allowing 3 analysts' deployment opportunity
- Test long range models
- Integrate charts into navigational systems
- USIABP buoy deployment
- NAVO sensor deployment



## **Questions and Comments**





Command Duty Officer nic.cdo@noaa.gov nic.cdo@navy.smil.mil

Operations Floor: (301) 817-3975 CDO: (301) 943-6977

https://usicecenter.gov



@usnatice