

## **Update and Future Plans**

Arctic Icebreaker Coordinating Committee | January 2020 Matthew Baker| NPRB Science Director

## Arctic IERP Background

- Funding partners: NPRB, Bureau of Ocean Energy Management, North Slope Borough/Shell Baseline Studies Program, Office of Naval Research Marine Mammals and Biology Program
- In-kind support: NOAA, University of Alaska Fairbanks, National Science Foundation, U.S. Fish & Wildlife Service
- \$18.6 million investment 2016-2021



How will reductions in Arctic sea ice and the associated changes in the physical environment influence the flow of energy through the ecosystem in the Chukchi Sea?

Arctic Shelf Growth, Advection, Respiration and Deposition (ASGARD) Rate Measurements

Sikuliaq in northern Bering and southern Chukchi Seas in June 2017 & 2018

Rate process measurements, physical, chemical, biological oceanography

10 process stations, experiments on plankton and sediment growth and respiration incubations

75 survey stations, CTD, phytoplankton, zooplankton, bongo, midwater, trawl



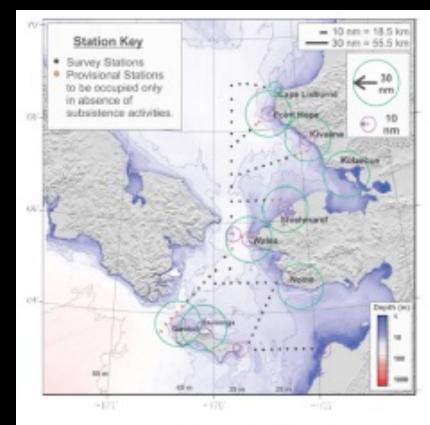


Figure 1: Map showing proposed ship stations and mooring locations of the Arctic Shelf Growth, Advection, Respiration and Deposition (ASGARD) measurements.

Arctic Shelf Growth, Advection, Respiration and Deposition (ASGARD) Rate Measurements

#### Moorings and underwater instrumentation

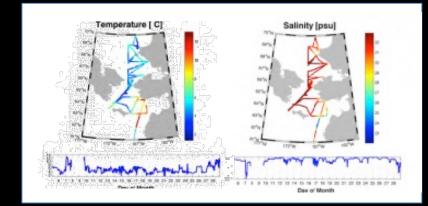
- marine mammal underwater calls, ship noises, and other sounds
- ocean temperature, salinity, and nutrient concentrations;
- amount and composition of water in flow
- amount of nutrients and algae in the water column
- deposition
- winds



Arctic Shelf Growth, Advection, Respiration and Deposition (ASGARD) Rate Measurements

Surface oceanographic measurements Hydrographic transects

Marine bird and mammal transects





Integrated Ecosystem Survey (Arctic IES

#### NOAA cruises in the Chukchi Sea, Aug-Oct 2017 & 2019

quantify physical and chemical environment; water mass, heat, nutrients; phytoplankton communities and growth rates; composition, abundance, biomass, and energy content of zooplankton and benthic, pelagic, and surface fishes, and the composition and relative abundance of marine birds/mammals



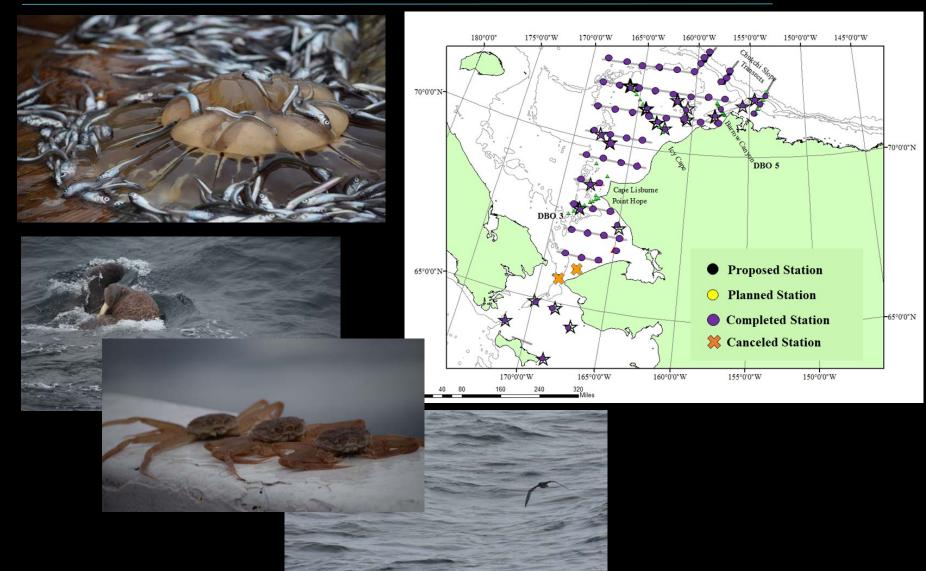


#### Arctic IERP Integrated Ecosystem Survey (Arctic IES





#### Integrated Ecosystem Survey (Arctic IES



Integrated Ecosystem Survey (Arctic IES)



Moorings and underwater recorders for year-round data collection

- Acoustic recorders on moorings in Bering Strait and southern Chukchi Sea
- Community observers onboard
- Russian scientists onboard



### **Coastal Communities Team**

Social science study on Chukchi Coastal Communities' Understanding of and Responses to Environmental Change

Henry Huntington, Huntington Consulting Julie Raymond-Yakoubian, Kawerak

Community representatives:

- Northwest Arctic Borough
- North Slope Borough
- Savoonga
- Little Diomede
- Buckland
- Kotzebue
- Kivalina
- Point Hope
- Point Lay
- Wainwright





### Communication

- Hub meetings prior to operations
- Marine radio updates every 6 hours
- Daily email reports from vessels
- Social media
- Cruise report distribution



### Communication

#### Annual/semi-annual presentations to:

- Arctic Waterways Safety Committee
- Alaska Eskimo Whaling Commission
- Indigenous People's Council on Marine Mammals



www.nprb.org/arctic-program

### Future IERP in the Northern Bering Sea

October 7, 2019

# NPRB Increases Funds for Arctic IERP Synthesis, Commits to Future IERP, and Seeks Funding Partners

The North Pacific Research Board decided at its Fall 2019 meeting to increase the funding allocated to the synthesis phase of the Arctic Integrated Ecosystem Research Program (IERP) from \$1 M to \$1.4 M. At the same time, it broadened the intended scope of the synthesis to include a pre-assessment phase for a new IERP that would continue integrated work in the Bering and Chukchi centered in, but not limited to, the Northern Bering Sea. The Board's decision stated:

"The Board wishes to augment by \$400,000 the \$1,000,000 already set aside for the Arctic IERP synthesis to not only leverage the IERP's data and insights for new analyses in the Arctic, but also serve as a pre-assessment phase for a new IERP that would continue integrated work in the Bering and Chukchi centered in the Northern Bering Sea. Items of interest include how shifts in environmental conditions and processes may influence species of commercial, ecological and subsistence importance, and implications for state and federal fisheries management and communities that depend on these resources. These dedicated funds, and this express commitment by the NPRB Board to fund a future IERP, will be used by staff to leverage additional financial and other support from potential partners."

### Future IERP in the Northern Bering Sea

#### Investment \$1.4 M Synthesis

- leverage data and insights for new analyses in the Arctic
- develop new collaborations with existing data

#### Assessment

- develop framework to inform new IERP (NBS)
- continue integrated work in the Bering and Chukchi
- areas of interest include:
  - how shifts in environmental conditions and processes influence species of commercial, ecological and subsistence importance
  - implications for state and federal fisheries management
  - implications for coastal communities
  - express commitment by NPRB to fund a future IERP
- interest in partnerships, investment, support from partners

### Timeline for future activities

- Arctic IERP synthesis 2022-2024
- New IERP kickoff 2025
  Coordinated field campaigns tentatively 2026-2028

#### **Contact Information**

- Matthew Baker, NPRB Science Director Matthew.Baker@NPRB.org, 907-644-6713
- Danielle Dickson, NPRB Senior Program Manager Danielle.Dickson@NPRB.org, 907-644-6716