NOAA Office of Ocean Exploration and Research DeSSC New Users Program

Rachel Medley Chief, Expeditions and Exploration Division



Inform traditional and renewable energy siting



Evaluate availability of critical minerals resources

OCEAN EXPLORATION



Seafloor Mapping



Visual Surveys



Sampling



Discover new species with biopharmaceutical/ biotechnology potential



Assess populations and habitats of managed marine species



Drive innovation of novel technologies




Inspire and educate the next generation of STEM professionals

Mechanisms to support ocean exploration

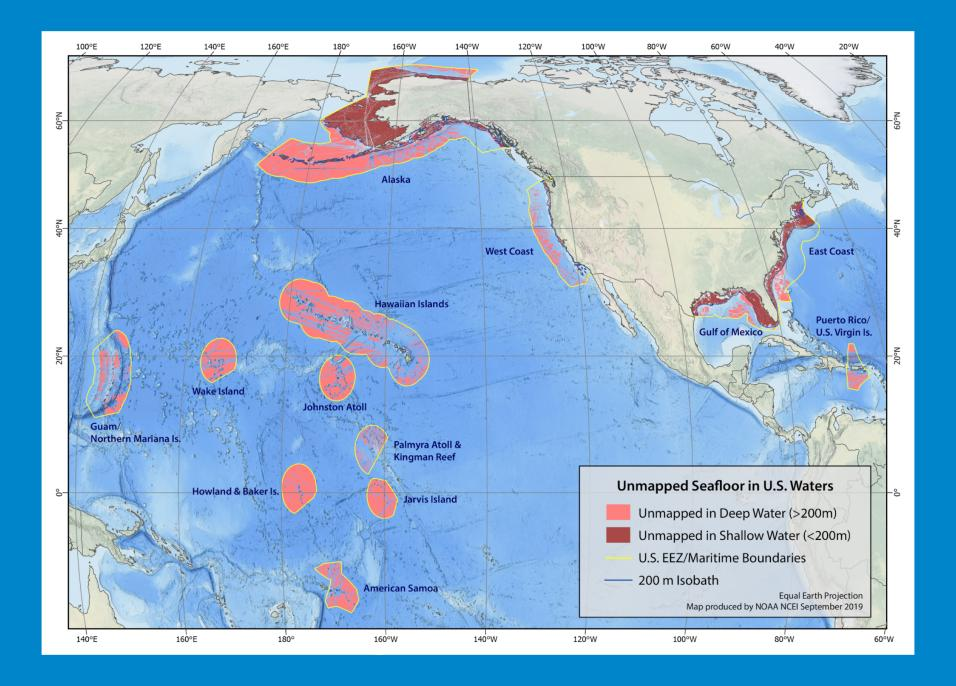
- **Dedicated Platform NOAA Ship** *Okeanos Explorer*
- Ocean Exploration Cooperative Institute New Cl awarded in May 2019. Partnership with URI, WHOI, USM, UNH, and OET.
- CRADAs All for maturation and investment of technology with industry
- Contracts Hydro surveys and data buys from industry
- Cross-agency partnerships NOAA works through the NOPP to facilitate exploration across the federal government, like with the DEEP SEARCH project and through the annual BAA funding call
- Competitive grant process FY20 proposals already in review. FY21 call for proposals in spring 2020



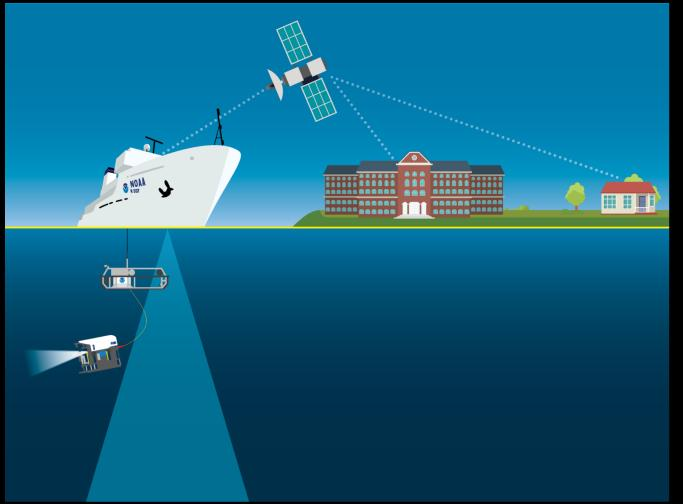








NOAA Ship *Okeanos Explorer:*A Dedicated Exploration Platform







Seirios and Deep Discoverer Dual Body ROV



• 250-6000 meters operating depths

• 11 cameras between 2 ROVs

Powerful lighting and high definition imaging

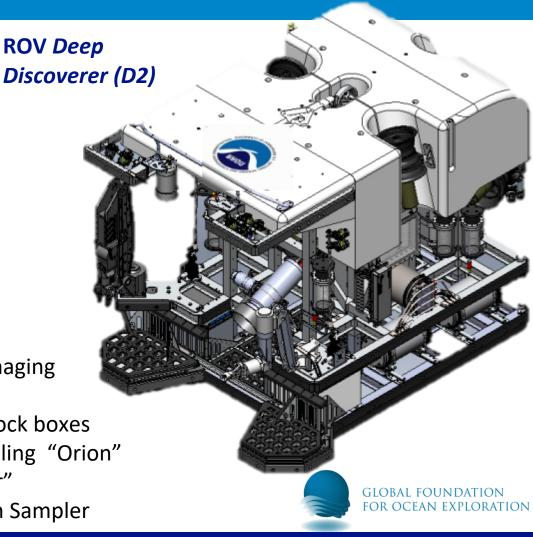
Temperature Probe, CTD, DO, LSS, ORP

4 bio boxes for storing samples and 2 rock boxes

• Manipulators: Hydraulic 7 Function Shilling "Orion"

& Kraft Telerobotics 7-function "Predator"

• Added in 2019: Niskin Bottles & Suction Sampler





ASPIRE Outcomes to date

Atlantic Seafloor Partnership for Integrated Research and Exploration

- Prioritized areas of interest to key partners and resource managers, including: Southeast Deep Coral Initiative, South Atlantic Fishery Management Council, Northeast Canyons and Seamounts Marine National Monument
- Began Canadian and European collaborations for 2019-2020 expeditions
- Contracted Fugro to map ~27,000 square kilometers on Blake Plateau



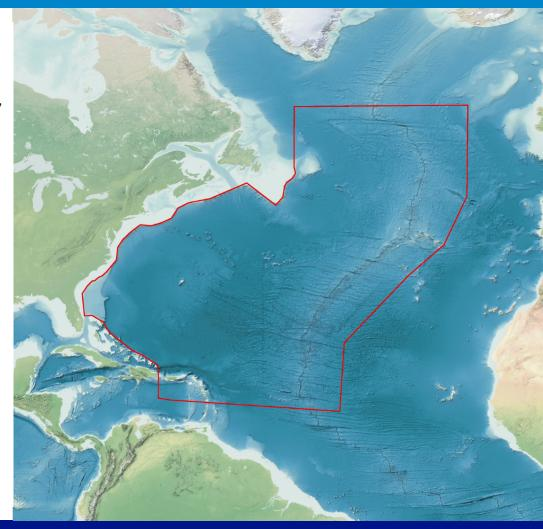
22 cruises



245,500+ km² mapped



134 vehicle dives

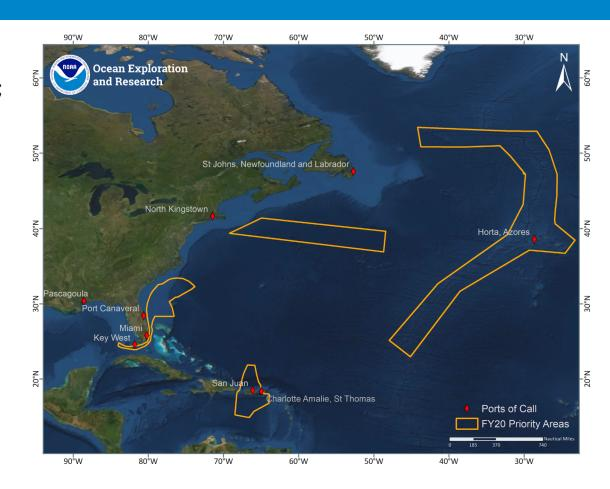




Okeanos Explorer in FY20

- U.S. Caribbean Mapping

 Extend US EEZ mapping;
 possible tech demo
 component.
- Voyage to the Mid-Atlantic Ridge - Three leg, 70-day expedition to MAR and Azores Plateau next summer.
- High Seas Mapping Transit mapping cruise to end the season and bring the ship back to RI homeport





How to get involved



rachel.medley@noaa.gov

OceanExplorer.NOAA.gov

