NOAA OMAO FY17 Accomplishments and FY18 Initiatives 2018 Fleet Improvement Committee Meeting 07/09/18

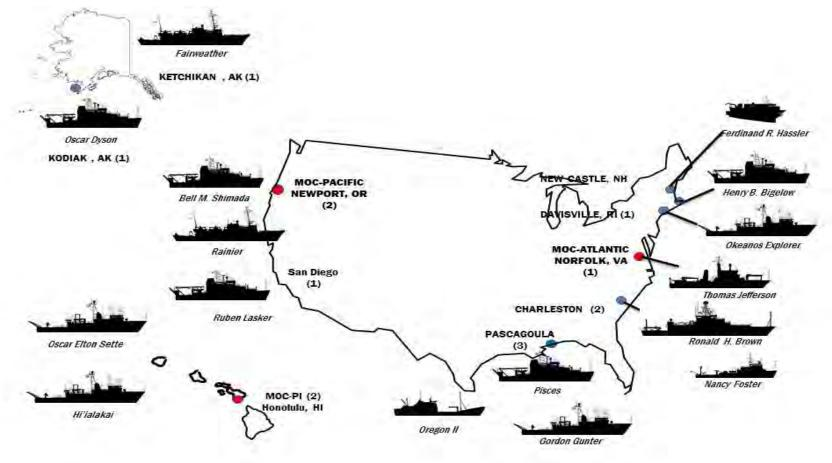


LCDR Stephen Barry, NOAA

Marine Advisor to the Deputy Director for Operations, Office of Marine and Aviation Operations



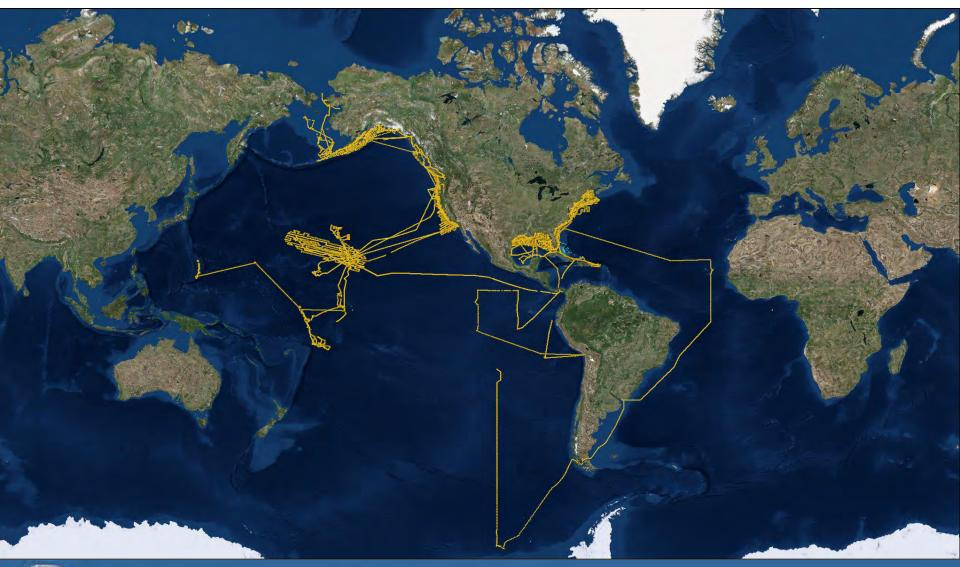
NOAA Ship Locations



Office of Marine and Aviation Operations

NOR

CY17 Field Season





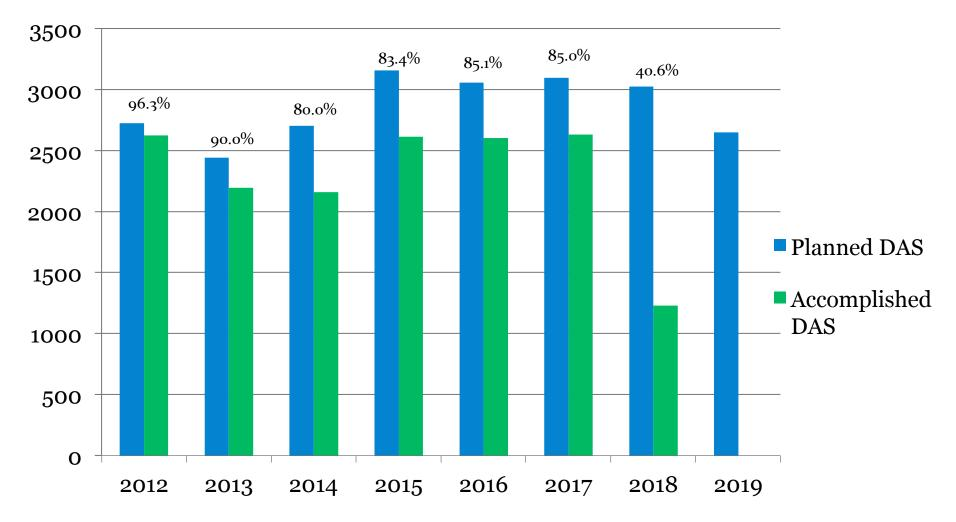
FY18 Fleet Allocation Plan

FY 2018 Fleet Schedule Version: OMAO Scheduler's Final FY201B President's Budget Fleet Allocation Plan Dated July 17,2017 (Primary Version) Type: Additional Version Schedule Level: OMAO Oct Dec Jan Feb Mar Jun Jul Nov Apr May Aug Sep MOC PACIFIC 6 Tran to 3 0 Dockside Repairs 3 Tr 3 G Tr 6 Trar bety OSCAR DYSON 227/233 Flee Fl inen le 0 4 0 Dockside Repairs 4 7 12 12 19 Alaska 19 Arctic 12 12 10 0 Mid 15 Alaska FAIRWEATHER 180/191 Fle Tr Tr HSRI Alaska Alaska Arctic Season Alas Alaska Alaska Alaska Emerging Access & Arctic Arctic Emerging Eme Emergin Emergina ins to (FA) Emerc Emerging Emerging Transit Access Access Access Repair Commerce merce 18 Alaska 13 6 0 Fle 0 Drydock Period - Location TBD 18 Arctic 19 Arctic 18 Arctic 0 Mid 31 CalDIG - California Sanctuarie Sani ONN ONMS Tra Shaked HSR Access & Access & Season Deepwater Investigations Alaska Emerging Access & Mappino Map Seat Seafloor fron 8 (RA) Emerging Commerce Transit Transit Transit Repair and Ground truthing 19 CalDIG: 22 Cascadia Margin **RAINIER 238/249** California Deeowater 18 Cascadia EXP Margin (IOCM 3 0 Drydock Period - Location TBD 0 1 FI F 15 Deep BELL M. SHIMADA 198/198 Tr Shaked G ptical and operative Fisheries Season Pelagic Applied Oceano sea survey methods. Macrov California and Corals fre 2 Renai 0 0 Mid 0 Drydock Period - Location TBD REUBEN LASKER 208/208 Fle Season nent Survey (HICEAS)-LASKER Shakedow fe. Ins Repair 0 Dockside Repairs 29 American Samoa and 10 21 American 27 American Samoa D Mid Season 25 FY18 NWH OF In HIJALAKAI 148/148 Shakedo Pacific Remote Island America Samoa and and Pacific Remote Repair RAMP Areas - Reef Samoa Pacific Remote Island Areas - Reef Northwester 12 Transit 0 Drydock Period - Location TBD 0 Fl OSCAR ELTON SETTE 195/195 Transit Shaked Se to from MOC ATLANTIC O Dockside Repairs 3 0 Post Repair & PIRATA Northeast Extension 44 GOSHIP - 107N 34 RAMA 85E+180\A 000 TAO (140W+125W O Dockside Repairs RONALD H. BROWN 227/280 M Fle Mid S/ Staging umal coupling o Sillins Seas 4 0 Dockside Repairs 30 New York Bight OFIN 4 0 Dry Dock - Location TBD 3 0 Interagency Coral Reel 21 Mapping 0 Mid 10 18 Benthic NANCY FOSTER 172/172 Tr S Shaked Tr Shaked Deepwater aval Atlantic Bluefin osystem Research Essential Fish Season Gray's Habitat Habitat in the US Mapping and Repair Reef 35 TJ-18-01 5 HS (TJ 138 TJ-18-01 1 D Mid Fl Season 0 Dockside Repairs Shaked In Repair THOMAS JEFFERSON 223/223 18 Puerto 11 14 -Rico Puerto, Puerto Rico-Rico-D 0 Fl Mid 23 ASPIRE-0 Dockside Repairs 24 ASPIRE-Gu OKEANOS EXPLORER 199/202 Caribbean/Gulf of **/IIRS** inh Atlantic of Mexico ransi Mexico. (near In Sea 0 0 Dockside Repairs 0 Mid Red Snapper Bottom Longline Survey mp/Bottomfish Survey Shaked Season Repair **OREGON II 211/211** 15 Gulf of 0 Dockside Repairs 0 0 Mid Fl Season Reef Fish Video Gulf of Mexico Marine Mammai Under Shaked PISCES 219/229 Maine ITAS/MOVE: eabird Assessment (Summer Harmful In Repair O Dockside Repairs 0 Dockside ammal & Seabir Viessco Marine St Fl GORDON GUNTER 180/180 Sh) esessment (Winter) Repairs looy Survey rtle Biology Survey ssessment Program) Fall Plank 4 Ur BC 0 Dockside Repairs 0 Mid Bottom Trawl Survey 4 East Coast Ocean 3 G HENRY B. BIGELOW 218/218 n - October/November S. Shaked Season cidification Cruise Acous awi Survey Repair Ranoi 0 Fle 70 Chesapeake Bay 3 0 Dockside Repairs 5 36 Major Port Charting & Mapping 35 Approaches to Jacksonville FERDINAND R. HASSLER 153/153 Tr Shakedi HS / Jacksonville, FL (Spring 2018) fre & (FH

Office of Marine and Aviation Operations

NOAR

NOAA Ships – Days at Sea



FY18 FAP Highlights

- o 3026 Planned Days at Sea
- Worldwide Expedition on *Ronald H. Brown* South Africa, Seychelles, India, Australia, Hawaii
- *Fairweather* Continuing Hydrographic Surveys in Arctic
- Thomas Jefferson Returning to Puerto Rico for Additional Hydrographic Surveys
- o **Okeanos Explorer** Beginning ASPIRE project in the North Atlantic
- o 50th Anniversary Celebration on *Rainier* and *Fairweather*



FY18 Maintenance Increase

- \$21.5 Million received in April to Address Fleet Deferred
 Maintenance
 - \$5 Million End of year awards for FY19 repair
 packages: moving execution of packages to the left
 as much as possible
 - \$3.7 Million towards deferred maintenance
 - \$1.3 Million unscheduled maintenance and repair period growth



Fleet Maintenance Initiatives

- Preventative Maintenance
- Configuration Management
- Inventory Management/Spares Program
- Service Life and Material Condition Assessments
- Long Range Maintenance Plans: FY20 FY29

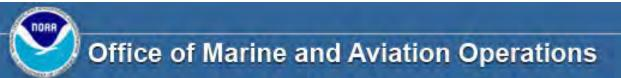


New Vessel Construction

o \$75 Million for New Vessel Construction

Bids Received Mid-July, Start Bid Review

Tentative Plan to Issue Award late September





- Operational funding to support NOAA Fleet has decreased every year since 2015
- Increase in FY18 maintenance funds will improve reliability rate in the long-term
- Goal to Increase Fleet Execution Rate



Questions?

 LCDR Stephen Barry, NOAA stephen.barry@noaa.gov 301-713-7890



