R/V Sikuliaq & CECSOP

- - - - - - -



College of Fisheries and Ocean Sciences

Brenda Konar & Lauren Frisch

Community and Environmental Compliance Standard Operating Procedure (CECSOP)



- 1. Provide guidance for researchers
- 2. Explain the standard operating procedures
 3. Avoid conflict



Community/Agency Review Process

- Modelled after the Arctic Waterways Safety Committee SOC document
- Reviewed by
 - National Science Foundation
 - Arctic Icebreaker Coordinating Committee
 - Arctic Waterways Safety Committee
 - Alaska Eskimo Whaling Commission
 - North Pacific Research Board
 - Alaska Sea Grant's Marine Advisory Program
 - UAF *Sikuliaq* Ship Committee
 - Multiple researchers

Document has been through peer-review

Marine Policy 86 (2017) 182-189

Contents lists available at ScienceDirect

Marine Policy

journal homepage: www.elsevier.com/locate/marpol

Development of best practices for scientific research vessel operations in a changing Arctic: A case study for R/V *Sikuliaq*

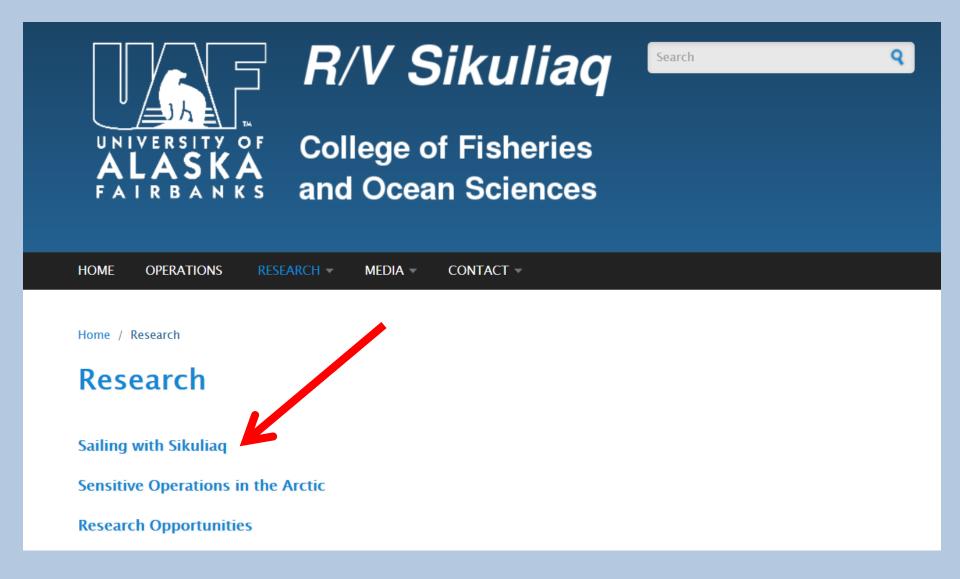
B. Konar*, L. Frisch, S.B. Moran

College of Fisheries and Ocean Sciences, University of Alaska Fairbanks, Fairbanks, AK 99775-7220, United States



MARIN





Home / Cruise Manual / Cruise Planning

Cruise Planning

SUBMITTED BY TJPIECHOCKI01 ON THU, 05/22/2014 - 19:48

Timeline for SIKULIAQ Cruise Planning - Contact US

1+Year-Milestone one year or greater prior to cruise

Requesting Shiptime

- Become familiar with the UNOLS Research Vessel Safety Standards
- Request Unmanned Aircraft Support Alaska Center for Unmanned Aircraft Systems Integration
- Request Telepresence Support SIKULIAQ Marine Superintendent

Additional 1+Year-Milestone one year or greater prior to cruise (For Arctic Operations)

- Community and Environmental Compliance Standard Operating Procedures (CECSOP) for R/V Sikuliag Research Operations
- Complete the SIKULIAQ Arctic Field Plan Form Form is used to generated a one page on science operations (Example of a one page)
- Become familiar with Sensitive Operations in the Arctic

6+Months-Milestones six months or greater prior to cruise

- Seek Clearance to work in Foreign EEZs
- Seek permitting applications and impact studies
- Request pooled UNOLS resources (Vans, Winches,,)
- Seek ITAR licensing for Science Supplied Systems and provide list of foreign national science party members. UAF Office of Research Integrity (Email UAF ORI)
- Perform a Risk Assessment on Science Operations Using the Green-Amber-Red (GAR) Model
- Begin filling out the SIKULIAQ cruise planning web form with personnel, operational areas, stations, etc (requires user login credentials)

Home / Cruise Manual / Cruise Planning

Cruise Planning

SUBMITTED BY TJPIECHOCKI01 ON THU, 05/22/2014 - 19:48

Timeline for SIKULIAQ Cruise Planning - Contact US

1+Year-Milestone one year or greater prior to cruise

Requesting Shiptime

- Become familiar with the UNOLS Research Vessel Safety Standards
- Request Unmanned Aircraft Support Alaska Center for Unmanned Aircraft Systems Integration
- Request Telepresence Support SIKULIAQ Marine Superintendent

Additional 1+Year-Milestone one year or greater prior to cruise (For Arctic Operations)

- Community and Environmental Compliance Standard Operating Procedures (CECSOP) for R/V Sikuliag Research Operations
- Complete the SIKULIAQ Arctic Field Plan Form Form is used to generated a one page on science operations (Example of a one page)
- Become familiar with Sensitive Operations in the Arctic

6+Months-Milestones six months or greater prior to cruise

- Seek Clearance to work in Foreign EEZs
- Seek permitting applications and impact studies
- Request pooled UNOLS resources (Vans, Winches,,)
- Seek ITAR licensing for Science Supplied Systems and provide list of foreign national science party members. UAF Office of Research Integrity (Email UAF ORI)
- Perform a Risk Assessment on Science Operations Using the Green-Amber-Red (GAR) Model
- Begin filling out the SIKULIAQ cruise planning web form with personnel, operational areas, stations, etc (requires user login credentials)



R/V Sikuliaq

Search

College of Fisheries and Ocean Sciences

HOME	CRUISE MANUAL 🔻	outreach 🤟	SCIENCE SUPPORT 🔻	Shoreside Support -	CONTACT US 🔻

Home / Outreach / R/V Sikuliaq Community and Environmental Compliance Standard Operating Procedure

R/V Sikuliaq Community and Environmental Compliance Standard Operating Procedure

SUBMITTED BY SJHARTZ ON THU, 04/06/2017 - 00:06

Full text in PDF

Jan 25 2017


Community and Environmental Compliance Standard Operating Procedures (CECSOP) for R/V Sikuliaq Research Operations

For more context on this document, read Development of best practices for scientific research vessel operations in a changing Arctic: A case study for R/V Sikuliaq.



Section 1: General guidance for research activities on R/V *Sikuliaq* Section 2: SOP's:

Pre-cruise Cruise Post-cruise Section 3: Roles and Responsibilities





Section 1: General guidance for research activities on R/V Sikuliaq

I. General Guidance for Research Activities:

A. If possible, research activities should be planned to avoid impacts on, or time/area conflicts with, maritime subsistence harvest areas, activities and marine resources

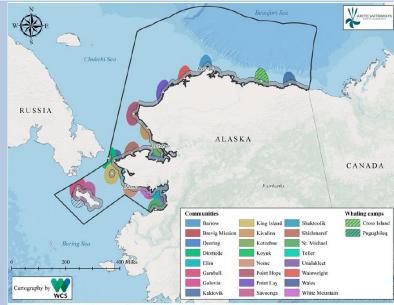


Figure 1. Arctic villages and coastal areas of concern per AWSC SOC for Research Cruise Operations Draft 22 Feb 2017 Version. Although not included in this graphic, Nuiqsut is also recognized as having a 30 nm boundary associated with the Colville River delta and will be added in a future version when the AWSC SOC graphic is updated.



Section 1: General guidance for research activities on R/V Sikuliaq

- I. General Guidance for Research Activities:
 - A. If possible, research activities should be planned to avoid impacts on, or time/area conflicts with, maritime subsistence harvest areas, activities and marine resources
 - B. To achieve research goals, while minimizing community impacts, discussions may be needed with potentially affected coastal communities if funded research activities cannot avoid impacts on and time/area conflicts with maritime harvest areas, activities, and resources; for example, when:
 - a. Activities are expected to cause conflict
 - b. Research is to be conducted within 50 nm of Barrow or within 30 nm of other coastal villages or established whaling camps (Figure 1)
 - c. Research is to be conducted within a distance of 12 nm (U.S. territorial limit) from the rest of the Arctic coastline



Section 2: SOP's: Pre-cruise

- 1-page project summary that presents the research questions, location and timing of the research, and general research activities to be conducted.
- Once the plan is finalized and has been agreed to, the research cruise will follow the plan unless there are extenuating circumstances.

Home / Cruise Manual / Cruise Planning

Cruise Planning

SUBMITTED BY TJPIECHOCKI01 ON THU, 05/22/2014 - 19:48

Timeline for SIKULIAQ Cruise Planning - Contact US

1+Year-Milestone one year or greater prior to cruise

Requesting Shiptime

- Become familiar with the UNOLS Research Vessel Safety Standards
- Request Unmanned Aircraft Support Alaska Center for Unmanned A craft Systems Integration
- Request Telepresence Support SIKULIAQ Marine Superintendent

Additional 1+Year-Milestone one year or greater prior to cruit (For Arctic Operations)

- Community and Environmental Compliance Sta
- Complete the SIKULIAQ Arctic Field Plan Form Form is used to generated a one page on science operations (Example of a one page)
- Become familiar with Sensitive Operations in the Arctic

6+Months-Milestones six months or greater prior to cruise

- Seek Clearance to work in Foreign EEZs
- Seek permitting applications and impact studies
- Request pooled UNOLS resources (Vans, Winches,,)
- Seek ITAR licensing for Science Supplied Systems and provide list of foreign national science party members. UAF Office of Research Integrity (Email UAF ORI)
- Perform a Risk Assessment on Science Operations Using the Green-Amber-Red (GAR) Model
- Begin filling out the SIKULIAQ cruise planning web form with personnel, operational areas, stations, etc (requires user login credentials)

QUESTIONS

RESPONSES 3

Sikuliaq Field Plan

The information you enter on this form will be turned into a one-page document. Please be brief!

We will use this document to communicate your planned scientific objectives to both the Arctic Waterways Safety Committee and the Alaska Eskimo Whaling Commission one month prior to their fall meeting to determine if you will need to attend either of these meetings, or separate meetings with potentially affected communities. If you do not need to attend one of these meetings in person, a representative of R/V Sikuliaq will bring this document to the meeting on your behalf.

Project title

Long answer text

PI(s)

Long answer text

Research questions

Beaufort Shelf Break Ecology—Plankton, Fish, and Belugas (2018)

Carin Ashjian (<u>cashjian@whoi.edu</u>), Woods Hole Oceanographic Institution, and colleagues

Research questions

- Why are beluga whales found along the shelf break in the Beaufort Sea?
- Do winds from the east produce good feeding conditions (lots of Arctic cod) for belugas along the shelf break?

Why we should care

Historically, beluga whales are often seen along the shelf break and deeper, but are not typically found further inshore on the shallow shelf where bowhead whales are usually seen. We think it is because the belugas can find high numbers of their arctic cod prey along the shelf break but not as many elsewhere.

What we will measure

We will measure plankton and fish distribution and abundance, fish diet, plankton nutritional value, temperature, salinity, and currents, and will observe marine mammal and bird occurrence from the bridge.

General 2018 cruise plan

We will pick up 4 oceanographic moorings (anchored to the seafloor) that have recorded marine mammal calls as well as temperature, salinity, currents, and zooplankton and fish distributions for a year. We will put back out two moorings to collect another year of data. We will sample the metrics listed above at locations that run from the shallow shelf (about 30 miles offshore) north across the shelf break into deeper water. We will sample at some locations several times. We need to sample during many types of wind conditions and especially during strong winds from the east.

Timeline

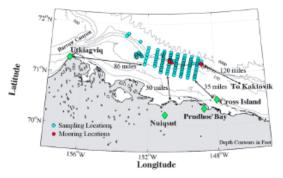
August 3: Leave Nome, Alaska August 3–5 or 6: Transit to Beaufort Shelf August 6–24: Work along Beaufort Shelf Break in study area August 24–27: Transit back to Nome August 27: Arrive in Nome

Daily science updates and additional information

We will have a community observer on board as part of our science party. Science updates will be sent out by Carin Ashjian; let her know at <u>cashjian@whoi.edu</u> if you want to be on the list. The project will be on Facebook, Instagram and Twitter. R/V *Sikuliaq* will be in regular communication with local communities.



Cruise track





Section 2: SOP's: During the Cruise

- Either *Sikuliaq* crew or the PI will email location, speed, direction and purpose of transit to interested people.
 - The need for a Local Expert will be determined during discussions with local communities.
 - A Protected Species Observer may also be required.



Section 2: SOP's:

Post-cruise

- Summary Report by PI
 - Presented at AWSC/AEWC
 - Posted on *Sikuliaq* website (pending)
- Summary Reports by PSO and LE
 - Posted on *Sikuliaq* website (pending)





Section 3: Roles and Responsibilities

 General descriptions of the roles and responsibilities of individuals associated with research cruises conducted on the R/V Sikuliaq



Home / Cruise Manual / Cruise Planning

Cruise Planning

SUBMITTED BY TJPIECHOCKI01 ON THU, 05/22/2014 - 19:48

Timeline for SIKULIAQ Cruise Planning - Contact US

1+Year-Milestone one year or greater prior to cruise

Requesting Shiptime

- Become familiar with the UNOLS Research Vessel Safety Standards
- Request Unmanned Aircraft Support Alaska Center for Unmanned Aircraft Systems egration
- Request Telepresence Support SIKULIAQ Marine Superintendent

Additional 1+Year-Milestone one year or greater prior to cruise (For Arctic Carations)

- Community and Environmental Compliance Standard Operating Cocedures (CECSOP) for R/V Sikuliag Research Operations
- Become familiar with Sensitive Operations in the Arctic

6+Months-Milestones six months or greater prior to cruise

- Seek Clearance to work in Foreign EEZs
- Seek permitting applications and impact studies
- Request pooled UNOLS resources (Vans, Winches,,)
- Seek ITAR licensing for Science Supplied Systems and provide list of foreign national science party members. UAF Office of Research Integrity (Email UAF ORI)
- Perform a Risk Assessment on Science Operations Using the Green-Amber-Red (GAR) Model
- Begin filling out the SIKULIAQ cruise planning web form with personnel, operational areas, stations, etc (requires user login credentials)

- Complete the SIKULIAQ Arctic Field Plan Form Form is us for generated a one page on science operations (Example of a one page)



photo Courtesy of Gay Sheffield

The Arctic polar regions have been home to humans for thousands of years. While much has changed since first contact between Inuit and Europeans more than one thousand years ago, many culturally and linguistically distinct peoples remain nutritionally, culturally and economically reliant on the available traditional marine based food resources. As scientific interest in the Arctic has increased so has the potential for conflicts between research and subsistence users, typically in biologically significant areas. Coastal Alaskans in western and northern Alaska are adapting to shifting industrial and environmental regimes. Whether you realize it or not, a visiting researcher faces an unusually high level of interest and scrutiny by local residents for two reasons:

- 1. Unintended impacts of research, such as ship noise, are known to alter the availability of marine-based food resources.
- 2. Coastal people are part of the ecosystem you are studying. It is important for communities to understand what you are doing, why and the results of your work

Gay Sheffield, Marine Advisory Program Agent – Bering Strait, University of Alaska

Recommended Links

- Principles for the Conduct of Research in the Arctic
- Guidelines for Improved Cooperation between Arctic Researchers and Northern Communities
- (USCG HEALY) A Primer for Marine Scientists Planning Shipboard Work in Alaskan Arctic and Sub-Arctic Waters
- Kawerak
- Alaskool
- Bering Strait Marine Life and Subsitance
- Traditional Knowledge BOEM
- Alaska Native Knowledge UAF
- Guidelines for Respecting Cultural Knowledge
- Arctic Waterways Safety Committee
- Environmental Compliance CH2MHILL

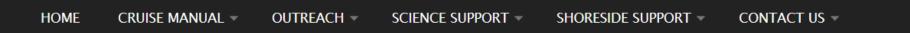
< Science Party Members Medical Forms	up	Shipping to the Seward Marine Center >
		Log in to post comments



R/V Sikuliaq

Search

College of Fisheries and Ocean Sciences



Home / Outreach / R/V Sikuliag Community and Environmental Compliance Standard Operating Procedure

R/V Sikuliaq Community and Environmental Compliance Standard Operating Proceduce tiving docu

SUBMITTED BY SJHARTZ ON THU, 04/06/2017 - 00:06

Full text in PDF

Jan 25 2017

Standard Operating Procedures (CECSOP) for R/V Sikuliag Research Operations Community and Environmental Complian

For more context on this document, read Development of best practices for scientific research vessel operations in a changing Arctic: A case study for **R/V** Sikuliag.

Questions or Comments:

- Brenda Konar, Associate Dean of Research bhkonar@alaska.edu, 907-474-5028
- Lauren Frisch, *Sikuliaq* Science Liaison lcfrisch@alaska.edu, 907-474-5350
- Doug Baird, Marine Superintendant ddbaird2@alaska.edu, 907-224-3392
- Lisa Clough & Holly Smith, National Science Foundation sikuna@nsf.gov



College of Fisheries and Ocean Sciences

