



HIKURANGI OCEAN BOTTOM INVESTIGATION OF TREMOR AND SLOW SLIP (HOBITSS) EXPERIMENT: RESULTS AND IMPLICATIONS

Heather R. Shaddox¹ & Susan Y. Schwartz¹

I. University of California Santa Cruz, Earth and Planetary Sciences, Santa Cruz, CA, United States

Hikurangi Ocean Bottom Investigation of Tremor and Slow Slip (HOBITSS) Experiment

GOALS

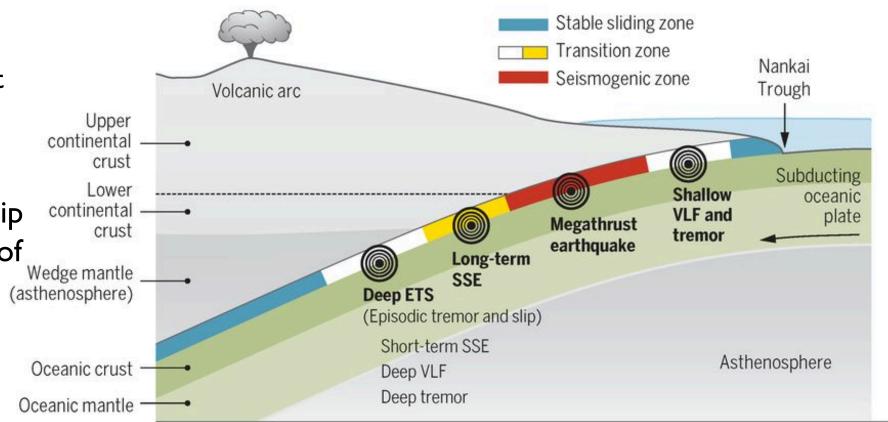
- Record a shallow slow slip event anticipated offshore of Gisborne, New Zealand in 2014-2015 using seafloor absolute pressure gauges as geodetic instruments for the first time to improve slip distribution.
- 2. Compare a well-located offshore slow slip event with related microseismicity recorded on ocean bottom seismometers.
- 3. Provide insight into the interplay of seismic and aseismic slip in the region, as well as the **relationship between shallow slow slip and seamount subduction, fluids, and microseismicity**.

Outline

- I. Shallow slow slip
- II. Hikurangi Ocean Bottom Investigation of Tremor and Slow Slip (HOBITSS) Experiment
 - I. Detection of 2014 Gisborne slow slip event
 - II. Microseismicity
 - III. Tectonic tremor
 - IV. Repeating earthquakes
 - V. Implications for seamount subduction and shallow slow slip
- III. Related work with offshore instrumentation
- IV. Additional HOBITSS work

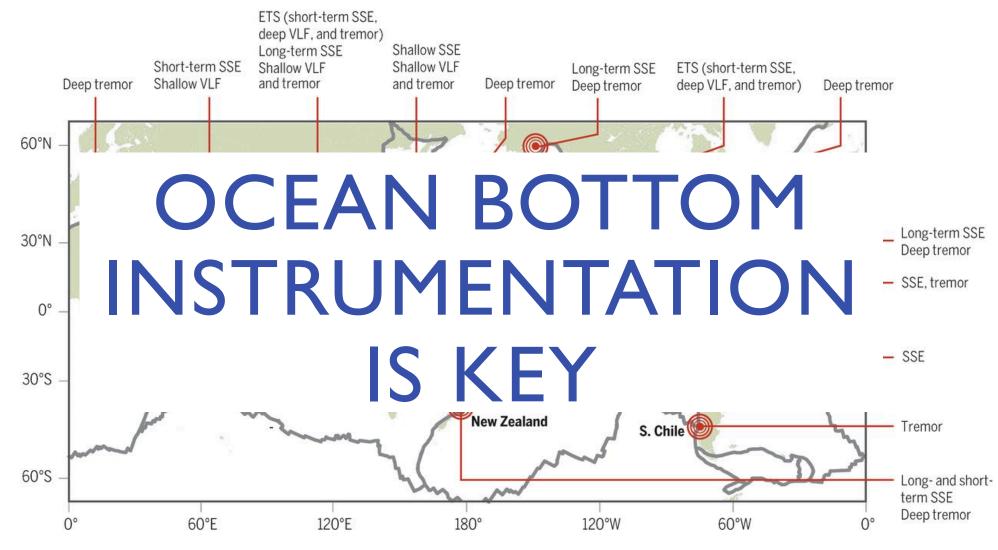
Slow Slip Events

- Slow slip events may precede and even trigger large megathrust earthquakes and are therefore critical to detect and understand.
- Detect geodetically
- Shallow, offshore slow slip c events are out of range of land cGPS
- May drive secondary microseismicity



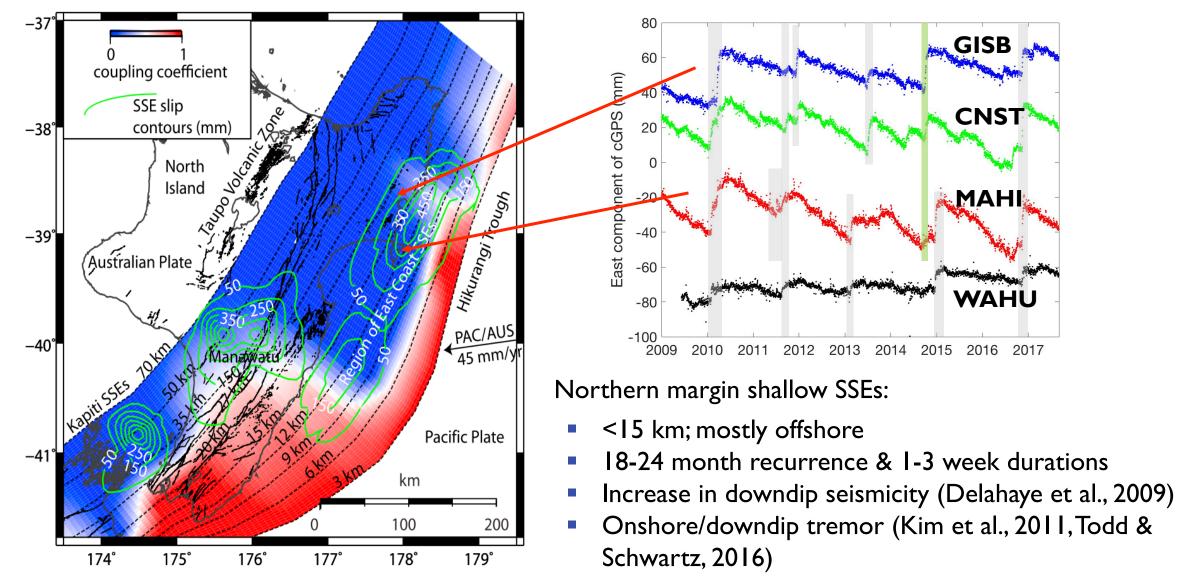
Obara & Kato, 2016, Science

Where do slow slip events occur?



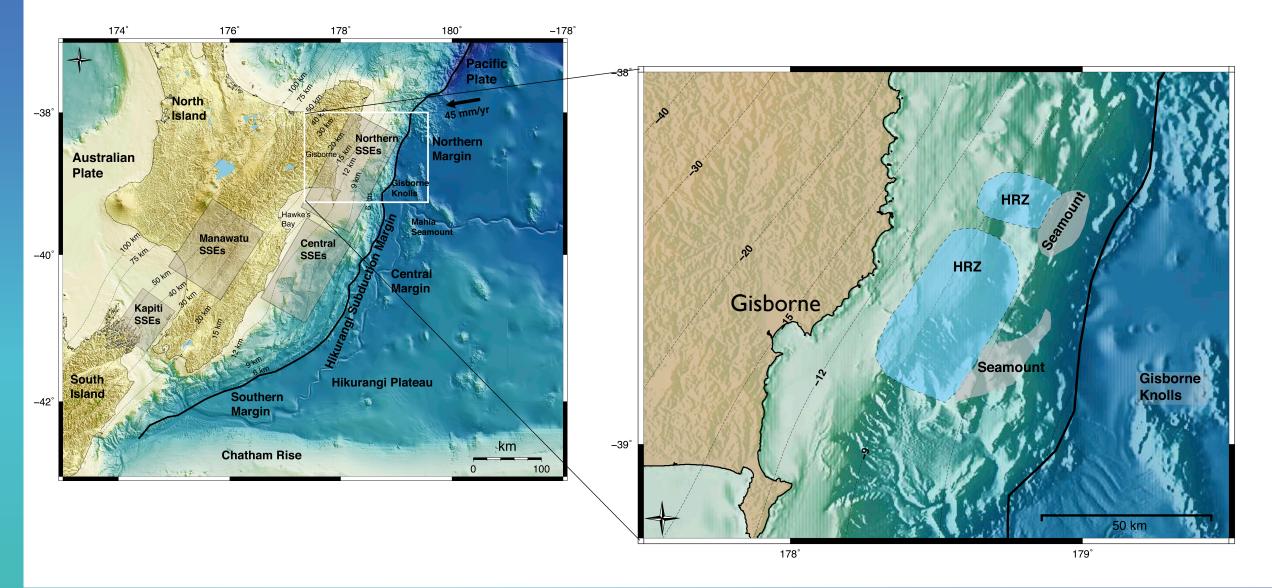
Obara & Kato, 2016, Science

Slow slip at the Hikurangi Margin

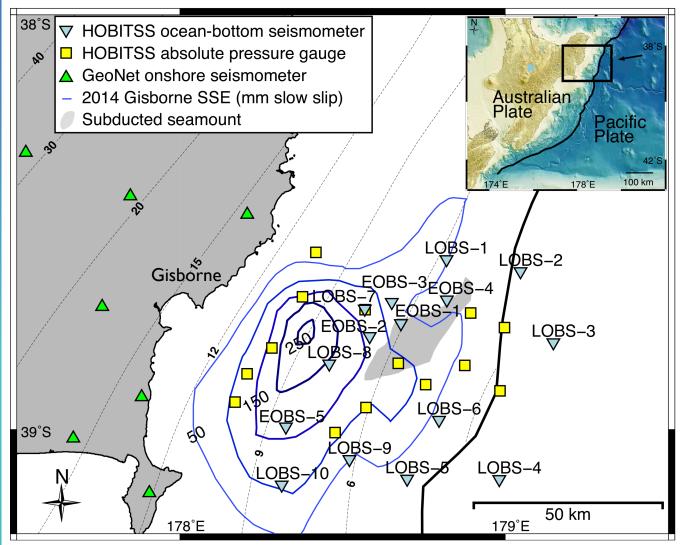


Wallace et al., 2012, JGR

Relationship between subducted seamounts, slow slip, and fluids at the Hikurangi Margin, New Zealand



Hikurangi Ocean Bottom Investigation of Tremor and Slow Slip (HOBITSS) Experiment



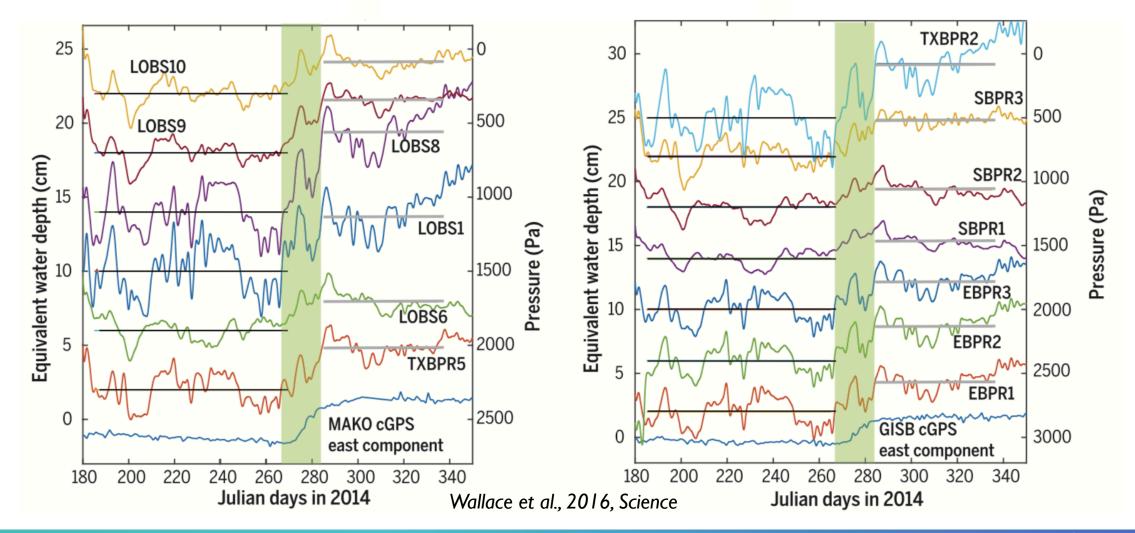
Shaddox & Schwartz, Geology, 2019

Deployed offshore Gisborne, New Zealand to record anticipated slow slip event

- May 2014 June 2015
- 24 absolute pressure gauges (APGs)
- I5 ocean-bottom seismometers (OBS)
- First experiment to use APGs as geodetic instruments

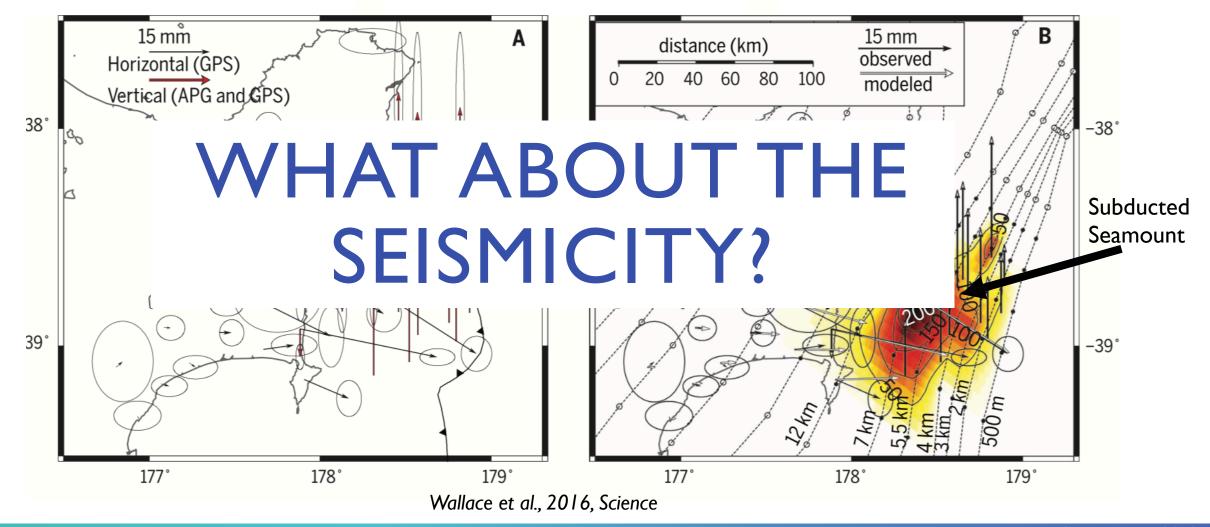
2014 Gisborne Slow Slip Event

Wallace et al. (2016) identified a pressure decrease on absolute pressure gauges in September/October 2014



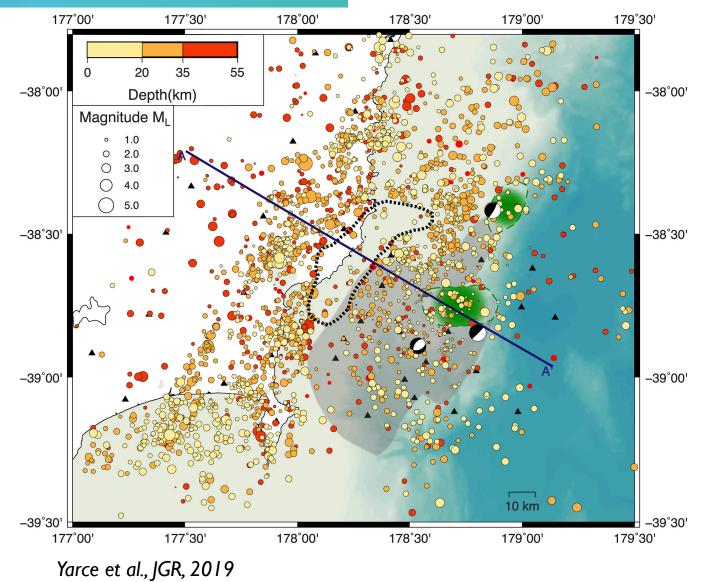
2014 Gisborne Slow Slip Event

Wallace et al. (2016) recorded a 2-3 week M_w 6.8 slow slip event (SSE) in September/October 2014 using the offshore absolute pressure gauges



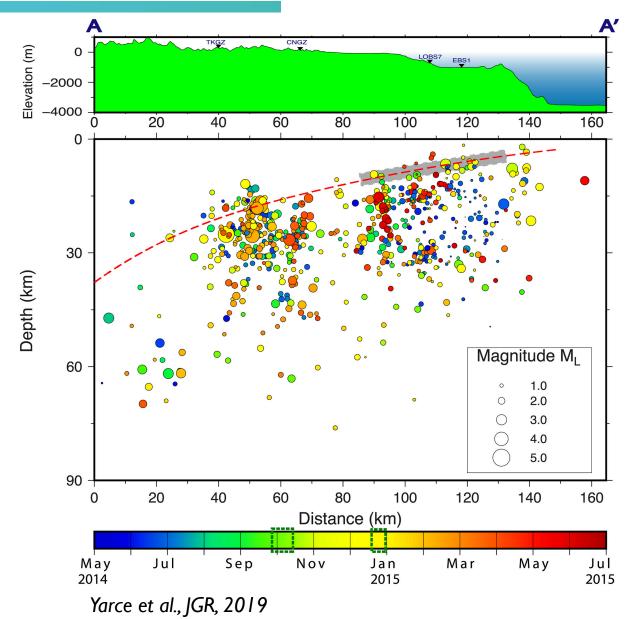
Microseismicity & 2014 Gisborne SSE

- Yarce et al. (2019) created a catalog of microseismicity during the HOBITSS deployment (May 2014 – June 2015) using OBS & land stations
- 2,300 earthquakes ranging in magnitude between 0.5 and 4.7, Magnitude of completeness = 1.5
- Twice as many events as standard catalog



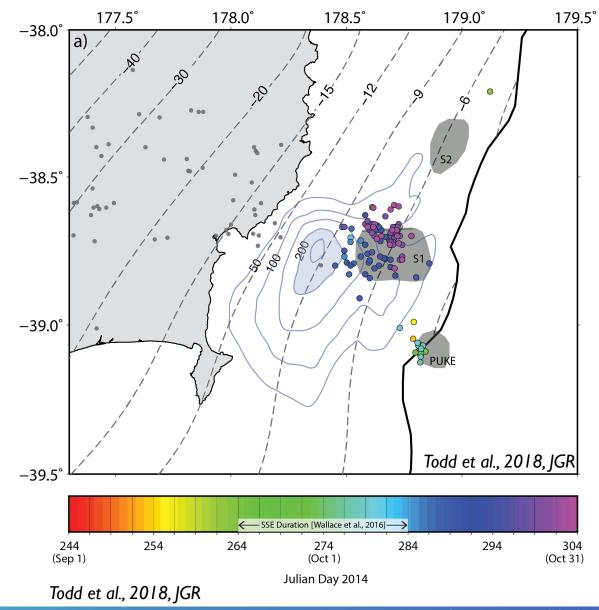
Microseismicity & 2014 Gisborne SSE

- Majority of earthquakes are within the subducting Pacific plate
- 20-km wide northeast trending gap in microseismicity borders the downdip edge of a slow slip patch.



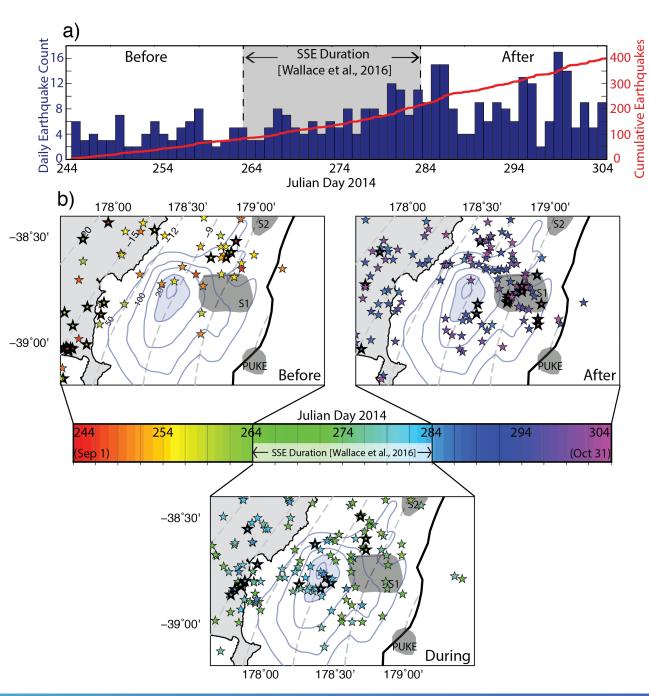
Tectonic tremor and the 2014 Gisborne SSE

- Todd et al. (2018) detect offshore tremor using the HOBITSS OBS stations
- First detection of offshore tremor in this region – because of offshore OBS!
- Tremor activity toward the end and after the 2014 Gisborne SSE
- Concentration at a subducted seamount



More Microseismicity & 2014 Gisborne SSE

- Todd et al. (2018) also created catalog of earthquakes for September & October, 2014
- Find increase in microseismicity toward the end and after the 2014 Gisborne SSE
- Concentrated at subducted seamount

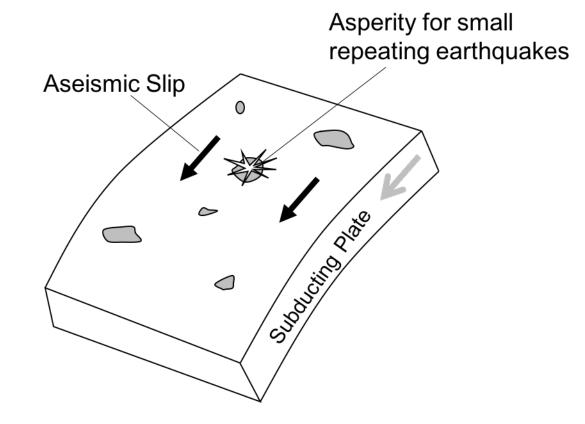


Repeating Earthquakes

 Events with nearly identical waveforms thought to repeatedly rupture the same way in the same location

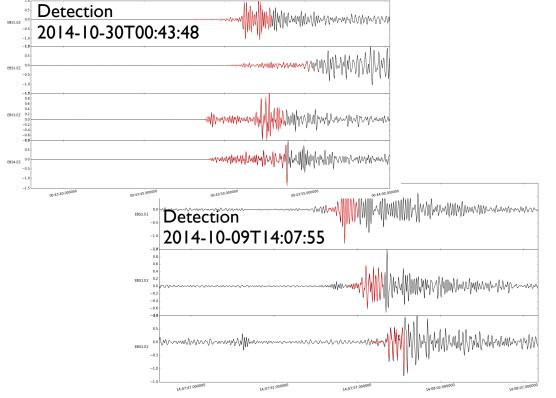
"Burst-type"

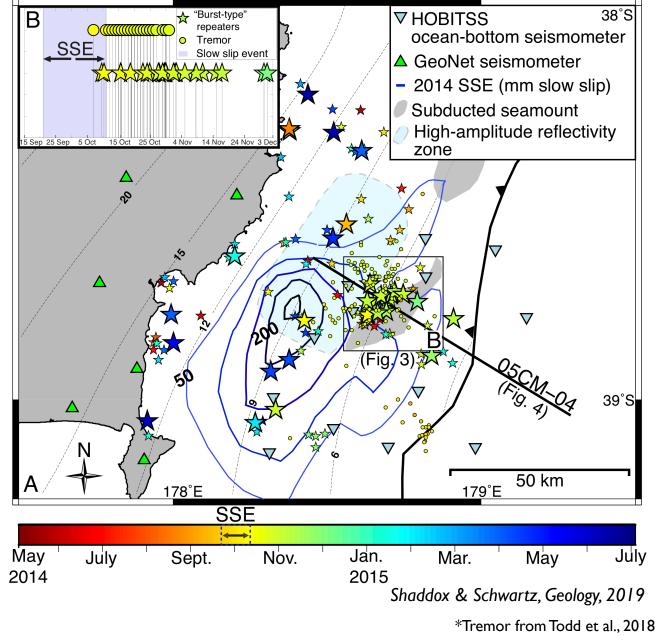
- Concentrated in time, short and irregular repeat intervals, variable magnitudes (Igarashi et al., 2003)
- Associated with afterslip following a mainshock
- Can be used to locate transient aseismic slip



Repeating Earthquakes & 2014 Gisborne SSE

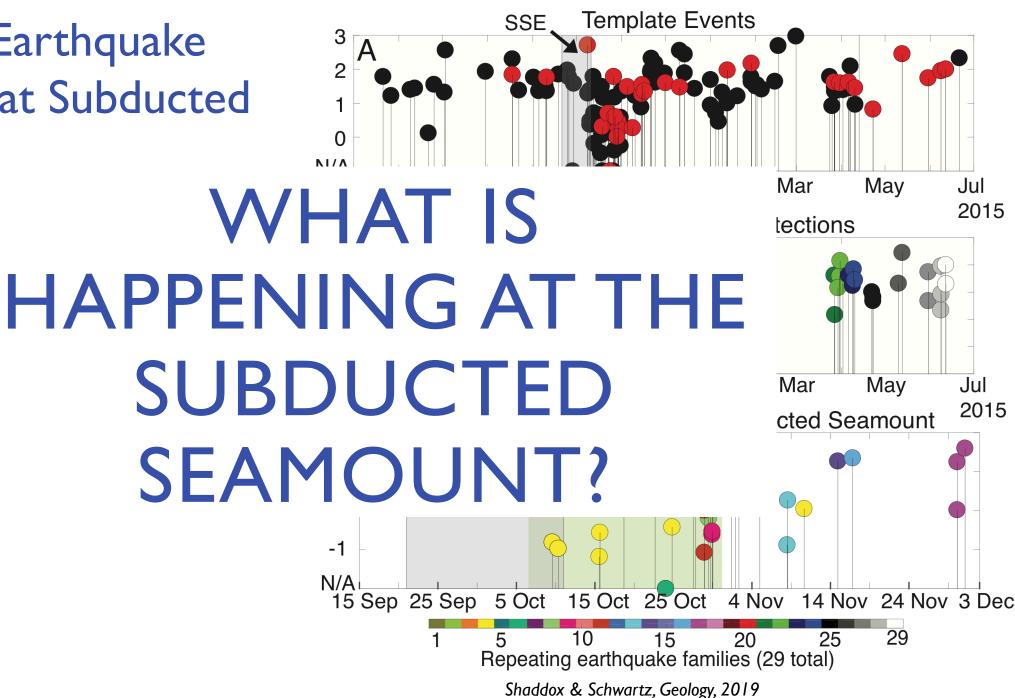
- 78 repeating earthquakes within 29 families
- Spatial clustering at subducted seamount after SSE





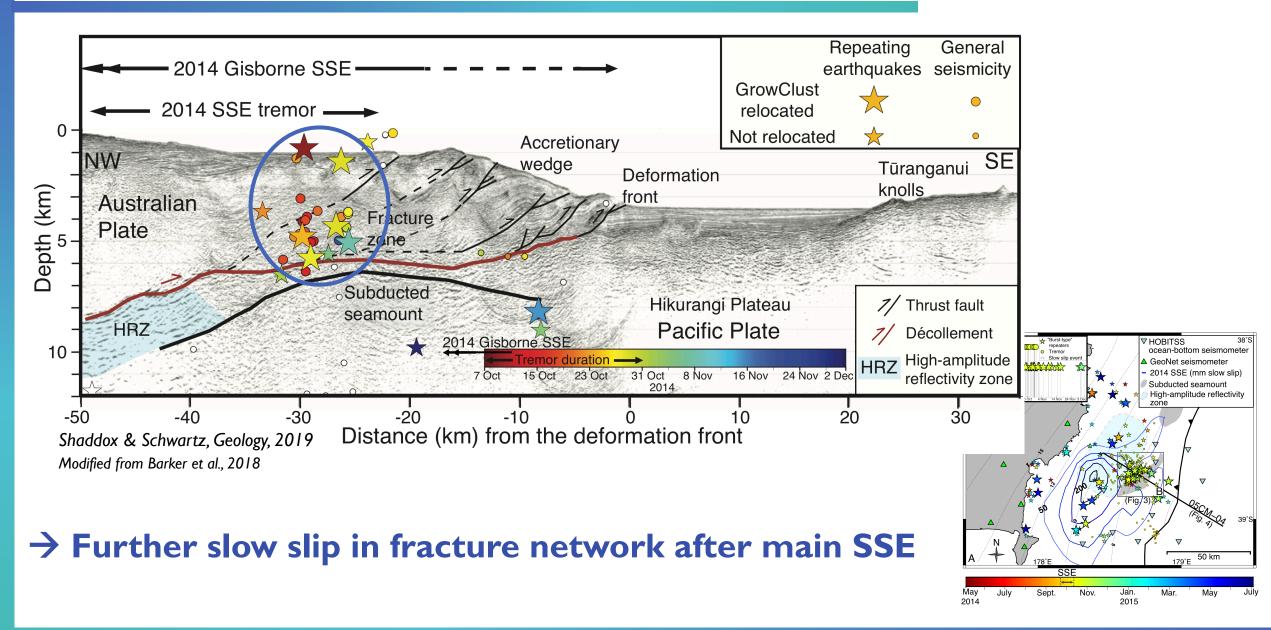
Repeating Earthquake Clustering at Subducted Seamount

- Up to 7 week
- Short & irreg
- Varying magn
- \rightarrow "Burst-type earthquake: afterslip



8 December 2019

What is going on at the subducted seamount?



8 December 2019

HOBITSS Conclusions

- I. Successfully detected and modeled offshore slow slip distribution using seafloor absolute pressure gauges, possibly extends to the trench
- 2. Detected and located offshore tectonic tremor, microseismicity, and repeating earthquakes using ocean bottom seismometers

2014 Gisborne SSE

Fracture

-20

-10 Distance (km) from the deformation front

Subducted

seamount

-30

2014 SSE tremor

0

Depth (km)

10

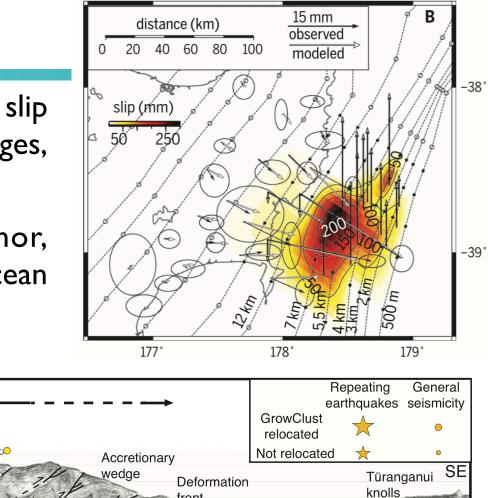
NW

Australian

-40

Plate

3. Find tremor, repeating earthquakes, and microseismicity within upper plate fracture network above a subducted seamount after main slow slip event – aseismic slip at the subducted seamount after the main slow slip event



Hikurangi Plateau

Pacific Plate

2014

31 Oct 8 Nov 16 Nov 24 Nov 2 De



20

7/ Thrust fault

HRZ High-amplitude

Décollement

reflectivity zon

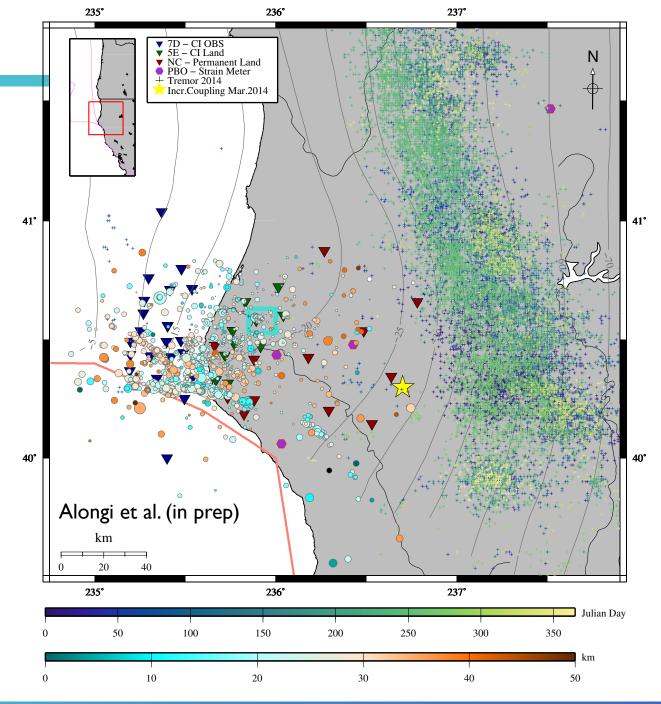
30

HOBITSS Implications

- I. Seamount subduction plays a key role in generation of shallow slow slip and microseismicity at the Hikurangi margin.
- 2. "Burst-type" repeating earthquakes may be a proxy for shallow slow slip in regions of subducted oceanic relief.
- 3. Combining ocean bottom seismometers, ocean bottom pressure, and offshore seismic imaging is key!

Southern Cascadia

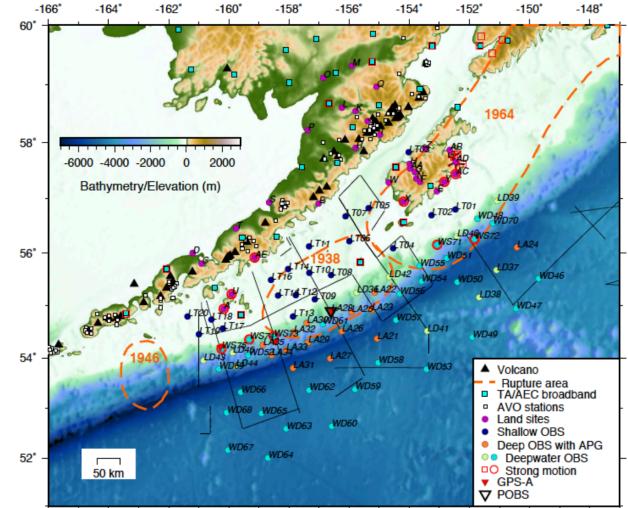
- Alongi et al. (in prep) made a seismic catalog using OBS from year
 4 of the Cascadia Initiative amphibious array
- Plate interface cluster of repeating earthquakes
- Potential strain transient updip of deep slow slip events



Alaska Amphibious Community Seismic Experiment

- 75 broadband ocean bottom seismometers and 14 absolute pressure gauges
- Rough incoming seafloor
- Repeating earthquakes and tremor associated with shallow, offshore slow slip & seamount subduction?





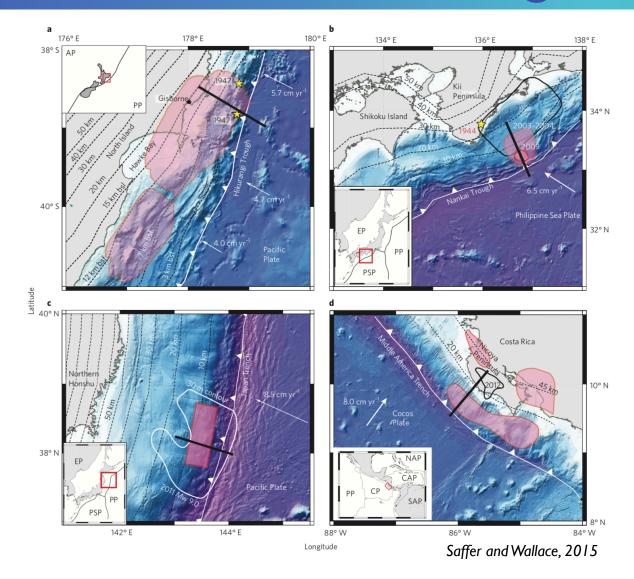
Additional HOBITSS Work

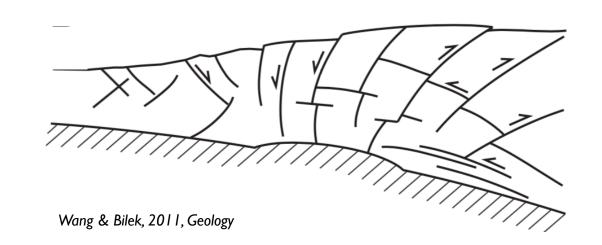
Published

- Wallace et al., 2016, Slow slip near the trench at the Hikurangi subduction zone, New Zealand, Science Geophysics Prize!
- Todd et al., 2018, Earthquakes and Tremor Linked to Seamount Subduction During Shallow Slow Slip at the Hikurangi Margin, New Zealand, JGR
- Shaddox & Schwartz, 2019, Subducted seamount diverts shallow slow slip to the forearc of the northern Hikurangi subduction zone, New Zealand, Geology
- Yarce et al., 2019, Seismicity at the Northern Hikurangi Margin, New Zealand, and Investigation of the Potential Spatial and Temporal Relationships With a Shallow Slow Slip Event, JGR
- Warren-Smith et al, 2019, Episodic stress and fluid pressure cycling in subducting oceanic crust during slow slip, New Zealand
 Nature Geoscience
- Zal et al. (accepted), Temporal variations in seismic anisotropy and VP/VS ratios during the 2014 HOBITSS SSE, New Zealand
- In Progress with Anne Sheehan, University of Colorado at Boulder
- Jenny Nakai: Attenuation tomography
- Jefferson Yarce: Body wave tomography
- Hongda Wang: Ambient noise tomography
- Melody Zhang: Slab converted phases

SUPPLEMENTAL SLIDES

Shallow SSEs and rough subducted seafloor





Template Matching

- Template earthquakes:
 - Used catalogs from both Yarce et al., 2019
 & Todd et al., 2018
 - Relocated in GrowClust (Trugman and Shearer, 2017)
 - Events with final locations in general region of 2014 Gisborne SSE & within 5 km of the plate interface are selected as templates – <u>123 Total</u>
- EQcorrscan (Chamberlain & Hopp, 2017)
- CC >= 0.95 at a minimum of 3 stations
 - Repeating Earthquake

