NOAA

FY19 Accomplishments and FY20 Initiatives UNOLS Annual Meeting

11/21/19




CDR Stephen Barry, NOAA


Office of Marine and Aviation Operations Marine Advisor



Agenda

- NOAA UNOLS Partnership
- NOAA FY19 Ship Fleet Activities
- NOAA FY20 Fleet Initiatives and Scheduling
- NOAA funded days on UNOLS vessels
- Fleet Recapitalization Status









NOAA – UNOLS Partnership

- $\circ~$ Council, RVOC, FIC, and Ship Scheduling Meetings
- $_{\odot}\,$ Schedule optimization between UNOLS operators and NOAA PI's
- UNOLS ships utilizing NOAA piers
- $\circ~$ UNOLS projects on NOAA ships
- Collaborative Buoy Operations
- MRP Planning and Lessons Learned





FY 2019 Field Season



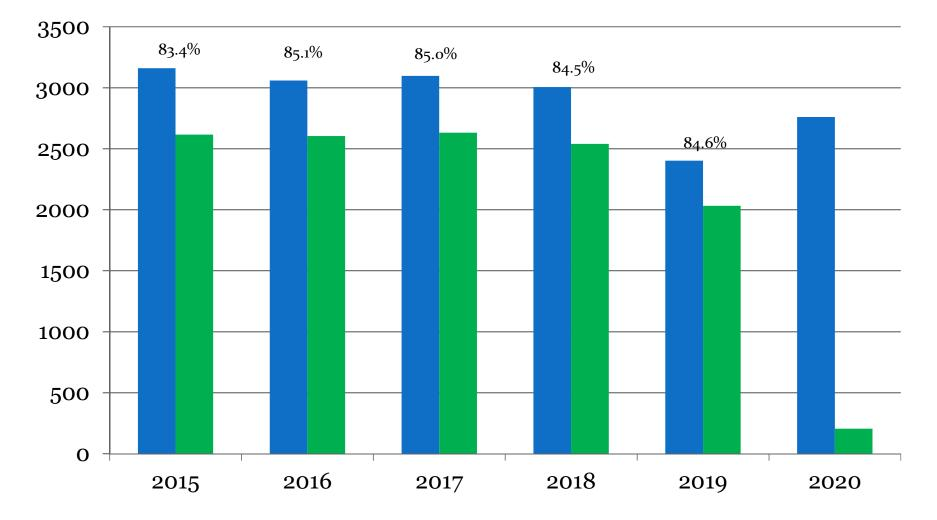


NOAA Fleet Highlights FY19

- Significant effort in the Spring and early Summer to recover and reschedule projects and vessel repair periods following 35-day lapse in appropriations.
- Successful continuation of EXPRESS project in Pacific and ASPIRE project in Atlantic.
- Hydrographic survey work in Arctic.
- Continuation of Post Hurricane Maria hydrographic surveys in Puerto Rico.
- Successful modification of *Rainier's* schedule and mission following unexpected unavailability of *Hi'ialakai*, including hydrographic surveys in Hawaiian and Northwest Hawaiian Islands.



NOAA Ships – Days at Sea





Fleet Allocation Plan FY20

MOC PACIFIC	DAS/OD	PFD	OCT NOV DEC JAN FEB MAR APR MAY JUN JUL AUG SEP
OSCAR DYSON	228/256	15	TR T DOCKSIDE REPAIRS OMAO T O TR WALL WALL WALLEYE AND CENTRAL LICE SEA NMFS ECOFO SOUTHER SOUTH CENTRAL LICE SEA NMFS ECOFO SOUTHER SEAN 22 BERIN 22 BERIN 22 BERIN 22 BERIN 22 SOUTH SOUTHE EASTE
FAIRWEATHER	185/219	10	EX CIMS F CIN DOCKSIDE REPAIRS OMAD 0 H RE REVI EAST EAST EAST EAST EAST EAST EAST EAST
RAINIER	180/220	0	DRYDOCK PERIOD - LOCATION TED OMAO T O H TRAN TRANSIT WAKE, GU NORTHWE 24 HYDRO NOS MID HYDRO S NOS MID HYDRO S NOS NORTHWE 26 NORTH
BELL M. SHIMADA	177/203	48	DRYDOCK PERIOD - LOCATION TED OMAO 0 V NASHINGT SAN DI 25 US WEST WASHINGT
REUBEN LASKER	198/216	42	Expres Express CALCOF NMFS DOCKSIDE REPAIRS OMAD DOCKSI O COR JUVEN NMFS JUVEN NMFS WEST NMFS WEST NMFS WEST NMFS H HIGH HIGH PR SAN DI 25 DOCKSIDE REPAIRS OMAD DOCKSI 0 O COR JUVEN NMFS JUVEN NMFS WEST NMFS WEST NMFS WEST NMFS US WE 23 US WE 24 US WE 20 US W 20 US
HI'IALAKAI	0/0	0	MCC-P INACTIVE OMAC
OSCAR ELTON SETTE	218/227	35	HHO DOCKSIDE REPAIRS OMAO WINTER NMFS WINTER NMFS VIRs O MONK SE NMFS BIGEYE MAFS SAMO NMFS M F MI MONK SE NMFS 22. DOCKSIDE REPAIRS OMAO P HINTER NMFS VIRS O MONK SE NMFS BIGEYE NMFS SAMO TRN M F MI MONK SE NMFS NORTHWE 27 THE RE 25 TERR 20 TERR M F MI MONK SE NMAIN 21
MOC ATLANTIC	, , , ,		
RONALD H. BROWN	241/308	20	DRYDOCK PE OMAO G O T NBTS- DAR ATOMI DAR ATOMI DAR ATOMI DAR ATOMI DAR ATOMI DAR DORTH 20 NORTH 20 NORTH 20 NORTH 20 NORTH 20 NORTH 20 SOUTH ATLANTIC 45 PIRATA (FN DAR TROPICAL N 31 P T NORTH 20 NORTH 20 NORTH 20 NORTH 20
NANCY FOSTER	140/149	10	DEEP MID DRYDOCK PERIOD OMAO S O CARIB CARIB NOS CRER CRER 2020 O GRAY MID M
THOMAS JEFFERSON	180/207	0	CH CHESA NOS WE STE 22 CHESA PE WESTERN DOCKSIDE REPAIRS OMAO O H LOUISIA LOUISIAN LOUISIAN LOUISIAN LOUISIAN LOUISIAN GARD GARD GARD GARD GARD CHARD
OKEANOS EXPLORER	196/267	45	BAHAM OAR BAHAM OAR B DOCKSIDE REPAIRS OMAD 0 EX-20 OAR EX-20-0 OAR EX-
OREGON II	178/181	32	SEAMAP SEAMAP GULF O GULF O GULF O GULF O SEAM O SEAMAP SEAM
PISCES	112/186	19	F DOCKSIDE REPAIRS OMAO DAD C SEAMAP GULF OF G
GORDON GUNTER	191/215	22	HAB NORTHEAS ECO DAYDOCK PERIOD - LOCATION TED OMAO O AMAPP NMFS AMAPP NMFS AMAPP NMFS CAPE 2.3 GULF C1 SEA DOCKSIDE OMAO I O FALL PL FALL PL GULF of
HENRY B. BIGELOW	180/180	18	A ABTS LE ABTS LE DOCKSIDE REPAIRS OMAO O SETS LE SETS L B ECOMON S O F BEAKED GULF O GULF O GULF O GULF O GULF O C ABTS LEG WESTERN
FERDINAND R. HASSLER	155/272	19	0 OPR- OPR SO SO SO SOUT SOUT SOUT SOUT SOUT SOUT
Fleet Totals	2759/3306	335	



105 0 Fleet Council Approval and Signatures - 8/19/2019 0

NESDIS OMAO Total

OAR

NWS


COMMENTS :

0 335



NOAA Fleet Initiatives FY20

- $\circ~$ Increased planned DAS and DAS execution rate
- Shift vessel repair periods to earlier in the fiscal year to allow for earlier start to the field season
- Enhanced focus on training for shipboard personnel
- Initiation of safety survey for all vessels and shoreside support offices



 Continued shift of *Rainier's* operational area and mission to cover loss of *Hi'ialakai*.



NOAA Funded Projects





Fleet Recapitalization

- NOAA AGOR Variant (NAV) source selection process finalized and Phase 1 (Preliminary/Contract Design) awarded FY19Q2
- Currently in the middle of Phase 1 Design Competition with 3 shipyards:
 - o Dakota Creek Industries, Inc.
 - Thoma-Sea Marine Constructors, LLC
 - VT Halter Marine, Inc.

Requirements definition for NOAA R/V Classes B and C underway



Questions?

 CDR Stephen Barry, NOAA stephen.barry@noaa.gov 301-713-7890



